Note: 7:15 a.m. is the proposed meeting time for the November 12th and December 10th JPACT meetings.



REVISED Joint Policy Advisory Committee on Transportation (JPACT) Meeting:

Thursday, October 8, 2009 Date:

Time: 7:30 to 9 a.m.

Place: Metro Regional Center, Council Chambers

7:30 AM **CALL TO ORDER & DECLARATION OF A QUORUM** Kathryn Harrington, Vice Chair 1. 2. INTRODUCTIONS Kathryn Harrington, Vice Chair CITIZEN COMMUNICATIONS ON NON-AGENDA ITEMS 3. **Kathryn Harrington, Vice Chair** 7:35 AM **COMMENTS FROM THE CHAIR & COMMITTEE MEMBERS** 

> November and December IPACT Meetings Begin at 7:15 a.m. Sign-up for Joint Metro Council, JPACT and MPAC Making the Greatest Place and Regional Transportation Plan Public Hearings

• Climate Change Prosperity Project

5. CONSENT AGENDA Kathryn Harrington, Vice Chair

7:45 AM Consideration of the JPACT Minutes for September 10, 2009 Resolution No. 09-4069, For the Purpose of Updating the

> Transportation Planning Public Involvement Policy to Conform to Public Involvement Requirements in the Current Federal

**Transportation Authorization Act** 

**INFORMATION / DISCUSSION ITEMS** 6.

7:50 AM 6.1 Making the Greatest Place (MGP) - INFORMATION / DISCUSSION

Overview of JPACT Unresolved Issues

**Robin McArthur** Chief Operating Officer Recommendation on MGP Kim Ellis Regional Transportation Plan Adoption Package and

**Upcoming Deadlines**:

1. November 2<sup>nd</sup> – Deadline for JPACT Members to Propose RTP Amendments

December 10th - IPACT Action By Resolution to "Accept" RTP

8:20 AM Draft Prioritization Factors for Corridor Refinement Plans -**Deborah Redman** 6.2

**DISCUSSION/DIRECTION** 

8:40 AM Alternative Mobility Standards - INFORMATION **Robin McArthur** 6.3

> **Iason Tell** ODOT Management Plan for American Recovery and Reinvestment Act **Jason Tell**

8:50 AM 6.4

for 2009-INFORMATION

9 AM 7. **ADJOURN** Kathryn Harrington, Vice Chair

The complete Making the Greatest Place Chief Operating Officer Recommendation report, including Regional Transportation Plan materials, can be accessed at following link: http://www.oregonmetro.gov/index.cfm/go/by.web/id=31389.

#### Upcoming Joint Metro Council, MPAC & JPACT Open Houses & Public Hearings:

- 1. Open house and public hearing on MGP and RTP scheduled for Thursday, October 8, 2009 at the Happy Valley Chamber and Fover. Open house at 4 p.m.; public hearing at 5:15 p.m.
- Open house and public hearing on MGP and RTP scheduled for Tuesday, October 13, 2009 at the Clackamas County Public Service Building. Open house at 4 p.m.; public hearing at 5:15 p.m.
- 3. Open house and public hearing on MGP and RTP scheduled for Thursday, October 15, 2009 at the Metro Regional Center, Council Chambers. Open house at 4 p.m.; public hearing at 5:15 p.m.
  - Material available electronically.

Robin McArthur Jason Tell

Kathryn Harrington, Vice Chair

Jason Tell



Meeting: Joint Policy Advisory Committee on Transportation (JPACT)

Date: Thursday, October 8, 2009

Time: 7:30 to 9 a.m.

Place: Metro Regional Center, Council Chambers

7:30 AM	1. 2. 3.		CALL TO ORDER & DECLARATION OF A QUORUM INTRODUCTIONS CITIZEN COMMUNICATIONS ON NON-AGENDA ITEMS	Kathryn Harrington, Vice Chair Kathryn Harrington, Vice Chair Kathryn Harrington, Vice Chair
7:35 AM	4.		<ul> <li>COMMENTS FROM THE CHAIR &amp; COMMITTEE MEMBERS</li> <li>November and December JPACT Meetings Begin at 7:15 a.m.</li> <li>Sign-up for Joint Metro Council, JPACT and MPAC Making the Greatest Place and Regional Transportation Plan Public Hearings</li> <li>Climate Change Prosperity Project</li> </ul>	
	5.		CONSENT AGENDA	Kathryn Harrington, Vice Chair
7:45 AM		*	Consideration of the JPACT Minutes for September 10, 2009	
		*	Resolution No. 09-4069, For the Purpose of Updating the	
			Transportation Planning Public Involvement Policy to Conform to	
			Public Involvement Requirements in the Current Federal Transportation Authorization Act	
	6.		ACTION ITEMS	
7:50 AM	6.1	*	Resolution No. 09-XXXX, For the Purpose of Approval of the Sunrise	Ross Roberts
7.50 AI4	0.1		Project Preferred Alternative – I-205 to Rock Creek Junction –	Cam Gilmour, Clackamas Co.
			APPROVAL REQUESTED	
	7.		INFORMATION / DISCUSSION ITEMS	
8 AM	7.1		Making the Greatest Place (MGP) - <u>INFORMATION / DISCUSSION</u>	
		*	<ul> <li>Chief Operating Officer Recommendation on MGP</li> </ul>	Robin McArthur
		*	<ul> <li>Regional Transportation Plan Adoption Package and Overview of JPACT Unresolved Issues</li> </ul>	Kim Ellis
			<u>Upcoming Deadlines</u> :	
			1. November 2 <sup>nd</sup> – Deadline for JPACT Members to Propose RTP	
			Amendments	
0.05.437	<b>7</b> 0		2. December 10 <sup>th</sup> – JPACT Action By Resolution to "Accept" RTP	D. I. D. I.
8:25 AM	7.2	*	Draft Prioritization Factors for Corridor Refinement Plans –	Deborah Redman
			<u>DISCUSSION/DIRECTION</u>	

The complete *Making the Greatest Place Chief Operating Officer Recommendation* report, including Regional Transportation Plan materials, can be accessed at following link: <a href="http://www.oregonmetro.gov/index.cfm/go/by.web/id=31389">http://www.oregonmetro.gov/index.cfm/go/by.web/id=31389</a>.

ODOT Management Plan for American Recovery and Reinvestment Act

#### Upcoming Joint Metro Council, MPAC & IPACT Open Houses & Public Hearings:

for 2009- INFORMATION

Alternative Mobility Standards - INFORMATION

- 1. Open house and public hearing on MGP and RTP scheduled for Thursday, October 8, 2009 at the Happy Valley Chamber and Fover. Open house at 4 p.m.; public hearing at 5:15 p.m.
- 2. Open house and public hearing on MGP and RTP scheduled for Tuesday, October 13, 2009 at the Clackamas County Public Service Building. Open house at 4 p.m.; public hearing at 5:15 p.m.
- 3. Open house and public hearing on MGP and RTP scheduled for Thursday, October 15, 2009 at the Metro Regional Center, Council Chambers. Open house at 4 p.m.; public hearing at 5:15 p.m.

**ADJOURN** 

8:40 AM

8:50 AM

9 AM

7.3

7.4

8.

 <sup>\*</sup> Material available electronically.

# 2009-10 JPACT Work Program 10/1/09

#### September 10, 2009 - Regular Meeting

- Release of Draft 2010-13 State Transportation
   Improvement Program (STIP) for public comment
   Information
- Making the Greatest Place Information
  - Preview of Chief Operating Officer recommendation
  - o Fall schedule/decision points
  - o Investing in the Greatest Place matrix
- Health assessment heath impact assessment on policies reducing VMT in Oregon metropolitan areas – Information

#### September 21st - Open House on MGP/RTP

*Time*: Open house from 2 to 4 p.m.

Location: Hillsboro Civic Center, Rm. 113A/B

#### September 22<sup>nd</sup> - Open House on MGP/RTP

*Time*: Open house from 5 to 7:45 p.m.

**Location**: Multnomah County Library, N. Portland Branch

#### <u>September 24<sup>th</sup> - Joint Metro Council, JPACT, MPAC</u> <u>Open House & Public Hearing on MGP/RTP</u>

*Time*: Open house at 4 p.m.; Public hearing at 5:15 p.m. *Location*: Beaverton City Hall

#### October 8, 2009 - Regular Meeting

- Revised public involvement policy for transportation planning Action
- Sunrise Project Preferred Alternative Action
- Making the Greatest Place Presentation:
  - Chief Operating Officer Recommendation on Making the Greatest Place – Introduction
  - o Draft RTP adoption package Information
- Draft prioritization factors for the Corridor Refinement Plan – Direction
- Alternative Mobility Standards Information
- ODOT management plan for American Recovery and Reinvestment Act for 2009 – Information

# October 1st - Joint Metro Council, JPACT, MPAC Public Hearing on MGP/RTP

<u>Time</u>: Open house at 4 p.m.; Public hearing at 5:15 p.m. Location: Gresham Conference Center, Oregon Trail Rm.

#### October 8th - Joint Metro Council, JPACT, MPAC Public Hearing on MGP/RTP

*Time*: Open house at 4 p.m.; Public hearing at 5:15 p.m. *Location*: Happy Valley Chamber and Foyer

# October 13th - Joint Metro Council, JPACT, MPAC Public Hearing on MGP/RTP

<u>Time</u>: Open house at 4 p.m.; Public hearing at 5:15 p.m. <u>Location</u>: Clackamas County Public Services Building

#### October 15th - Joint Metro Council, JPACT, MPAC Public Hearing on MGP/RTP

<u>Time</u>: Open house at 4 p.m.; Public hearing at 5:15 p.m. *Location*: Metro Regional Center, Council Chambers

#### November 12, 2009 - Regular Meeting

#### Note: JPACT meeting will begin at 7:15 a.m.

- Regional Transportation Plan Discussion/direction
  - 1. RTP Performance Targets
  - 2. Corridor refinement plan priorities
  - 3. Public comment log
- 2010-13 State Transportation Improvement Program (STIP) – Action

#### December 10, 2009 - Regular Meeting

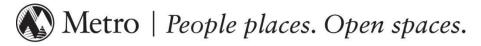
#### Note: JPACT meeting will begin at 7:15 a.m.

 "Accept" 2035 draft RTP Adoption Package, Pending Air quality Conformity – Action

<ul> <li>January 14, 2010 - Regular Meeting</li> <li>Federal priorities</li> <li>Climate change and Global Warming Commission announcement</li> </ul>	February 11, 2010 – Regular Meeting  ■ RTO evaluation results - presentation by Dr. Jennifer Dill, PSU  ■ RTO work plan and budget for FY 2010-11  February 2010 – JPACT Retreat (Tentative)  ■ Climate Change Prosperity Project review  ■ Greenhouse gas, University of Oregon climate change study, etc.
March 4, 2010 - Regular Meeting  March 9th - 11th - IPACT Washington, DC Trip	April 8, 2010 - Regular Meeting
May 13, 2010 - Regular Meeting	June 10, 2010 - Regular Meeting
July 8, 2010 - Regular Meeting	August 12, 2010 - Regular Meeting
September 2, 2010 - Regular Meeting	October 14, 2010 - Regular Meeting
November 4, 2010 - Regular Meeting	December 9, 2010 - Regular Meeting

# Parking Lot:

- When to consider LPA/RTP actions for I-5/99W
  Update on House Bill 2001
- Request to the Oregon Transportation Commission to amend the mobility policy



# Joint Policy Advisory Committee on Transportation MINUTES

September 10, 2009 7:30 a.m. – 9:00 a.m. Council Chambers

MEMBERS PRESENT<br/>Carlotta Collette, ChairAFFILIATION<br/>Metro CouncilSam AdamsCity of PortlandRex BurkholderMetro Council

Nina DeConcini Department of Environmental Quality

Craig Dirksen City of Tigard, representing the cities of Washington Co.

Fred Hansen TriMet

Kathryn Harrington Metro Council

Donna Jordan City of Lake Oswego, representing the Cities of Clackamas Co.

Lynn Peterson Clackamas County

Jason Tell Oregon Department of Transportation, Region 1
Don Wagner Washington Department of Transportation

MEMBERS EXCUSED AFFILIATION

Shane Bemis City of Gresham, representing the cities of Multnomah Co.

Royce Pollard City of Vancouver
Roy Rogers Washington County
Steve Stuart Clark County
Ted Wheeler Multnomah County
Bill Wyatt Port of Portland

ALTERNATES PRESENT
Tom Brian
Dean Lookingbill

AFFILIATION
Washington County
SW Washington RTC

Troy Rayburn Clark County

<u>STAFF</u>: Andy Cotugno, Christina Deffebach, Tom Matney, Robin McArthur, Kelsey Newell, Kathryn Sofich, Ina Zucker.

#### 1. CALL TO ORDER AND DECLERATION OF A QUORUM

Chair Carlotta Collette declared a quorum and called the meeting to order at 7:33 a.m.

#### 2. <u>INTRODUCTIONS</u>

There were none.

#### 3. <u>CITIZEN COMMUNICATIONS ON NON-AGENDA ITEMS</u>

There was none.

#### 4. COMMENTS FROM THE CHAIR & COMMITTEE MEMBERS

Chair Collette made the following announcements:

- The November JPACT meeting conflicts with the National League of Cities annual conference. She polled members on their attendance and availability of the meeting. Staff will follow up via e-mail to confirm;
- JPACT member attendance at the Joint Metro Council, MPAC and JPACT public hearings on Making the Greatest Place (MGP) and Regional Transportation Plan (RTP);
- Transportation Speaker Series presentation by Mr. Naveen Lamba of IBM regarding Congestion Pricing;
- Active Transportation: Metro's Active Transportation TIGER Grant Application; and
- Intertwine and Park(ing) Event.

#### 5. <u>CONSENT AGENDA</u>

#### Consideration of JPACT meeting minutes for August 13, 2009

<u>MOTION</u>: Commissioner Lynn Peterson moved, Councilor Donna Jordan seconded, to approve the JPACT meeting minutes for August 13, 2009.

ACTION TAKEN: With all in favor, the motion passed.

#### 7. <u>INFORMATION/ DISCUSSION ITEMS</u>

#### 7.1 Release of Draft 2010-13 State Transportation Improvement

Mr. Jason Tell briefed the committee on the State Transportation Improvement Program (STIP) update.

The OTC recently approved moving forward with the 2010-2013 STIP development process based on legislative action titled the Jobs and Transportation Act and new financial projections. Target funding in Region 1 for the Bridge, Preservation, Operations and Safety programs have been reduced from the original 2010-13 targets by \$20 million. The original target for

modernization was \$15 million. The new target offered an additional \$26 million, totaling \$41 million for modernization projects for Region 1.

ODOT staff is currently reviewing all projects to determine the best solutions for addressing the target reductions and is beginning conversations with stakeholders. Region 1 will submit a revised recommended list of draft projects for consideration to the OTC to be taken out for public comment consistent with the updated STIP outreach timeline. JPACT is scheduled to discuss this issue at their November meeting.

#### Committee discussion included:

- Replacing preservation funds with modernization funds will involve postponing
  preservation projects or reducing those projects from a 3R designation to a 1R
  designation in order to cut costs;
- The need to look to other funding sources that could leverage preservation projects; and
- The importance of prioritizing and appropriating funds in order to make strides with ITS and TSMO.

#### 7.2 Making the Greatest Place

Metro Chief Operating Officer (COO) Michael Jordan briefed the committee on the upcoming COO recommendation for Making the Greatest Place (MGP), to be released September 15, 2009. The recommendation policy package will include a draft RTP, Urban Growth Report, and guidelines for Urban and Rural Reserves. A 30-day public comment period will commence on September 15<sup>th</sup>.

The committee is scheduled to discuss the MGP COO recommendation more in-depth at their October 8<sup>th</sup> meeting.

The committee then discussed the following items:

- Quantifying the efficiency of potential projects in the context of investments; and
- Performance measurement that takes into account carbon measures.

Ms. Christina Deffebach of Metro provided a brief presentation on the local aspirations investment matrix which illustrates local and regional investments that are in place or currently being implemented in the region's centers, corridors and employment areas to realize local jurisdictions' aspirations.

# 7.4 Health Impact Assessment on Policies Reducing Vehicle Miles Traveled (VMT) in Oregon

Mr. Mel Rader of Upstream Public Health presented on healthy transportation policy and vehicle miles traveled (VMT). The presentation covered the following issues:

- Major health impacts of transportation policy;
- The magnitude of the transportation and health linkage;
- Steps for designing health into transportation and planning;
- Health benchmarks for transportation, food access, schools and air quality;

- Definition and objectives of Health Impact Assessments (HIA) on VMT;
- Pathway between built environment and health;
- Pathway between increasing costs of driving and health;
- Data on sprawl, increasing travel costs, physical activity;
- Vulnerable populations and unequal burden of health impacts; and
- Recommendations: Increase density within UGB, create more mixed-use neighborhoods, increase access to public transit, and increase cost of driving.

#### 8. ADJOURN

With no further business, Chair Collette adjourned the meeting at 9:04 a.m.

Respectfully submitted,

Tom Matney

Tom Matney

**Recording Secretary** 

# ATTACHMENTS TO THE PUBLIC RECORD FOR SEPTEMBER 10, 2009

The following have been included as part of the official public record:

ITEM	TYPE OF DOCUMENT	DOC DATE	DOCUMENT DESCRIPTION	DOCUMENT NO.
4	Handout n/a		Active Transportation - Thursday	091009j-01
4	Handout	n/a	Active Transportation - Friday	091009j-02
4	Handout	n/a	Active Transportation - Saturday	091009j-03
7.2	Handout	09/09/09	Investing in Great Places matrix	091009j-04
7.3	PowerPoint	09/10/09	Healthy Transportation Policy and Vehicle Miles Traveled	091009j-05
7.3	Report	05/09	Health Impact Assessment on Policies Reducing Vehicle Miles Travelled in Oregon Metropolitan Areas	091009j-06
-	Handout	n/a	Green Scene	091009j-07

### BEFORE THE METRO COUNCIL

FOR THE PURPOSE OF UPDATING THE	) RESOLUTION NO. 09- 4069			
TRANSPORTATION PLANNING PUBLIC INVOLVEMENT POLICY TO	) Introduced by Michael Jordan, with			
CONFORM TO PUBLIC INVOLVEMENT	) Concurrence of David Bragdon			
REQUIREMENTS IN THE CURRENT FEDERAL	) Concurrence of Bavia Biagaon			
TRANSPORTATION AUTHORIZATION ACT	)			
WHEREAS, federal transportation legislation requires urban areas, through a Metropolitan Planning Organization (MPO), to develop and implement continuing and comprehensive Transportation planning processes that include a public involvement process that is periodically reviewed and updated; and  WHEREAS, the last review and update occurred in 2004; and  WHEREAS, the most current transportation authorization act, the Safe, Accountable, Flexible, Efficient Transportation Equity Act: A Legacy for Users (SAFETEA-LU), includes new and enhanced				
public involvement requirements; and				
WHEREAS, the first State of Oregon land u	use goal is public involvement; and			
WHEREAS, Metro supports the goals of providing complete information, timely public notice and early and continuing involvement of the public in the development and review of Metro's transportation plans, programs and projects and constantly seeks ways to improve public involvement processes; and				
WHEREAS, Metro involved the Metro Conthe public involvement policy; and	nmittee on Citizen Involvement (MCCI) in reviewing			
	ablic comment period between May 21 and July 6, on the Metro's web site and electronically distributed hal boundary as well as to individuals and groups on			
	by the Metro Council that the Public Involvement hibit A attached and incorporated into this resolution, asportation planning process.			
ADOPTED by the Metro Council this 10 <sup>th</sup> c	lay of September, 2009.			
	D 11D 1 G 11D 11			
	David Bragdon, Council President			
Approved as to Form:				
Daniel B. Cooper, Metro Attorney				

www.oregon**metro.gov** 

# Public involvement policy for transportation planning

**DRAFT** 

July 2009

Metro | Joint Policy Advisory Committee on Transportation

Metro's web site: www.oregonmetro.gov

Metro is the federally mandated metropolitan planning organization designated by the governor to develop an overall transportation plan and to allocate federal funds for the region. The Joint Policy Advisory Committee on Transportation (JPACT) is a 17-member committee that provides a forum for elected officials and representatives of agencies involved in transportation to evaluate transportation needs in the region and to make recommendations to the Metro Council. The established decision-making process assures a well-balanced regional transportation system and involves local elected officials directly in decisions that help the Metro Council develop regional transportation policies, including allocating federal transportation funds.

#### NONDISCRIMINATION NOTICE TO THE PUBLIC

Metro hereby gives public notice that it is the policy of the Metro Council to assure full compliance with Title VI of the Civil Rights Act of 1964, the Civil Rights Restoration Act of 1987, Executive Order 12898 on Environmental Justice and related statutes and regulations in all programs and activities. Title VI requires that no person in the United States of America shall, on the grounds of race, color, sex, or national origin, be excluded from the participation in, be denied the benefits of, or be otherwise subjected to discrimination under any program or activity for which Metro receives federal financial assistance. Any person who believes they have been aggrieved by an unlawful discriminatory practice under Title VI has a right to file a formal complaint with Metro. Any such complaint must be in writing and filed with the Metro's Title VI Coordinator within one hundred eighty (180) days following the date of the alleged discriminatory occurrence. For more information, or to obtain a Title VI Discrimination Complaint Form, see the web site at www.oregonmetro.gov or call 503-797-1536.

#### 1.0 INTRODUCTION

This document presents policies and procedures for public involvement to ensure

- that Metro, as the federally mandated, state designated Metropolitan Planning Organization (MPO) for the Portland metropolitan region, meets the spirit and intent of applicable federal and state public involvement laws, regulations and authorities contained in the Safe, Accountable, Flexible, Efficient Transportation Equity Act—A Legacy for Users (SAFETEA-LU)<sup>1</sup> and the guidance in Oregon state planning goal 1:citizen involvement<sup>11</sup>
- that Metro, as a recipient of federal dollars, promotes equity and environmental justice to meet the spirit and intent of Title VI of the Civil Rights Act of 1964<sup>iii</sup>, The Civil Rights Restoration ACT of 1987, ivExecutive Order 12898 on Environmental Justicev; Executive Order 13166 on Limited English Proficiencyvi; the National Environmental Policy Act of 1969 (NEPA) vii; and the Americans with Disabilities Act (ADA)viii
- that regional transportation plans and projects reflect public priorities and values
- transparency and accountability in Metro's planning and decision-making and promote excellence in regional planning.

#### Scope

The policies in this document apply to all development of and updates to these policies and to Metro administered transportation planning and investments, including updates to the Regional Transportation Plan (RTP), the Metropolitan Transportation Improvement Program (MTIP) and corridor planning.

For jurisdictions and agencies to receive federal funding through Metro-administered programs or projects, they must certify that they have conducted appropriate public involvement.

#### Schedule review and revision

These policies will be reviewed at least every four years and revised to reflect changes in federal or state public involvement requirements. A 45-day public comment period will be held prior to adoption of new public involvement policies or major revisions to existing policies. ix

#### **Definitions**

A glossary of terms as they are used in this context is included at the end of this document.

#### 2.0 METRO COMMITTEE FOR CITIZEN INVOLVEMENT

The Metro Committee for Citizen Involvement (MCCI) was established under Metro's home-rule charter in 1992 to assist with the development, implementation and evaluation of Metro's citizen involvement program and advise on how to best involve residents in regional planning activities. This committee also fulfills the guideline in state planning goal 1, which calls for regional agencies to use existing local citizen involvement programs established by counties and cities.

MCCI reviews and comments on public involvement plans agency-wide, including those developed for transportation plans and projects. The composition of the committee is not specified in the Metro charter, but state goal 1 (above) requires that the committee include representatives of the geographic areas of interest in land-use decisions. MCCI currently recruits representatives from county citizen involvement organizations, representatives from areas outside Metro's boundary, residents from Council districts in region, and at-large representatives. Recruitment is openly publicized. Terms are for two years, and members have the option of serving up to three terms.

#### 3.0 METRO PUBLIC INVOLVEMENT POLICIES AND PROCEDURES

Metro public involvement policies reflect requirements in SAFETEA-LU; The National Environmental Policy Act of 1969 (NEPA), Title VI of the 1964 Civil Rights Act; Executive Order 12898 on Environmental Justice; Executive Order 13166 on Limited English Proficiency; the Americans with Disabilities Act (ADA); and Oregon state planning goal 1: public involvement.

**SAFETEA-LU** expanded public involvement requirements first introduced in 1991 with the Intermodal Surface Transportation Equity Act (ISTEA) and strengthened in 1998 in the Transportation Equity Act for the 21<sup>st</sup> Century (TEA-21). The expanded requirements added the need for early and continuous public involvement in planning, and for information to be presented in ways that make it understandable and accessible to the general public.

**The National Environmental Policy Act of 1969 (NEPA)** established a national policy for the protection of the environment. NEPA requires the consideration of potential impacts on social and natural resources during transportation decision-making.

**The Americans with Disabilities Act (ADA)** requires reasonable efforts be made to accommodate citizens with disabilities who wish to attend public meetings.

**Title VI of the 1964 Civil Rights Act** provides that no person in the United States shall, on the ground of race, color, national origin, or sex be excluded from participation in, be denied the benefits of or otherwise be subjected to discrimination under any program or activity receiving federal financial assistance. Executive Order 12898 on Environmental Justice requires equity in distribution of benefits and burdens of transportation plans and projects, and Executive Order 13166 on Limited English Proficiency requires proactive efforts to engage people with limited English proficiency in the planning process.

**Oregon state planning goal 1: citizen involvement** requires each governing body to adopt and publicize a program for citizen involvement that is appropriate to the scale of its planning effort. The public involvement program should allow for continuity of information and enable citizens to understand the issues. Goal 1 also calls for regional agencies to use existing local citizen involvement programs established by counties and cities.

These Federal and state requirements form the foundation of Metro public involvement policies with certain procedures required to implement those policies. In addition to the required procedures, Metro may recommend additional activities to help promote more meaningful or effective involvement, greater transparency and accountability in decision-making, and excellence in regional planning.

# 3.1 Early and continuous public involvement<sup>xxi</sup>

#### Required procedures

**Plans and programs:** Metro will involve the public early and continuously throughout the planning process in developing major plans and programs, including the RTP, the Metropolitan Transportation Improvement Program (MTIP), corridor plans, and high-capacity transit lines plans.

**Draft Environmental Impact Statement (DEIS):** Metro will involve the public early in developing the DEIS, beginning the Purpose and Need statement and including a formal public comment opportunity. \*ii

## **Recommended procedures**

**Early contact with stakeholders:** Stakeholders in the planning process should be identified at the beginning of the planning process and notified of key decision points or opportunities to provide input.

#### 3.2 Reasonable access to information

#### Required procedures

**Access to information:** The public will be provided reasonable access to technical information, and public information will be made available in electronically assessable formats, such as the World Wide Web.

**Visualization techniques:** Metro will employ electronic methods and visualization techniques, such as maps and charts, to provide information to the public. Metro will maintain a project web site where current information on major projects will be posted.

**Languages other than English:** If a plan or project significantly affects a population known to speak a language other than English, key information about the plan or project, the effect on the area, schedule of events and notices of public involvement opportunities will be made available in that language. Significance can refer either to the impact of the project or to the fact that the project will affect an area in which 5% or more of the people speak another language.

**Contact information:** Contact information for a staff person who can answer questions and provide more information will be included in all public notices and major publications.

#### **Recommended procedures**

**Plain language:** Information that the public needs to understand a program, project or plan should be written in plain language, with unusual terms defined and a minimum of jargon.

**Interactivity:** Where appropriate, information should be presented in an interactive format.

# 3.3 Access to public meetings

#### **Required procedures**

**Convenient times and locations:** All Metro's public meetings will be held at convenient times and in locations that meet the requirements of the Americans with Disabilities

#### **Recommended procedures**

**Accessible by public transportation:** All Metro's public meetings should be held in locations accessible by public transportation. Notices of those meetings should include information about the transit lines that serve those locations as well as the TriMet web address for route-planning and scheduling information.

# 3.4 Timely information

#### **Required procedures**

**Timely manner:** Information about projects and plans will be provided to the general public, affected public agencies, representatives of transportation agencies, private sector transportation entities and other interested parties, including segments of the community affected by transportation plans, programs, and projects in a timely manner.

# 3.5 Adequate public noticexiii

#### **Required procedures**

**Timing of notices:** Notice of public involvement opportunities will be provided with adequate time for public review and comment prior to key decisions. Notice of RTP, MTIP and DEIS public comment opportunities must be published on Metro's web site 45 days prior to the opening of the opportunity.

**Notice to minority, low-income, and people with limited English proficiency:** Staff must take steps to notify minority and low-income people and people with limited English proficiency of comment opportunities. Notices must describe how to request translators, interpreters or services for those with a hearing disability.

#### **Recommended procedures**

**Notice to organizations:** Interested organizations that hold monthly meetings should receive notice of RTP, MTIP and DEIS public involvement opportunities 45 days prior to the opportunity, to allow time for one meeting cycle to occur where members can be informed of the opportunity. The general public should receive notice at least one week before the opportunity.

**Notice content:** At a minimum, notices should name the project, plan or program; describe how to participate in the opportunity at hand; provide the location of events or how and where to submit comments; and provide the beginning and ending times and dates for all public comment opportunities.

# 3.6 Public comment opportunities

#### Required procedures

**General:** Public comment will be sought prior to adoption of a final RTP, the allocation of funding to projects in the MTIP process and public involvement policies and on major changes or amendments to these plans and policies.

**Public involvement policies:** The public comment period on new or revised public involvement policies shall be at least 45 days.

**RTP and MTIP:** The public comment period on a draft RTP or MTIP and major amendments to the RTP or MTIP shall be at least 30 days for transportation plans and 45 days for those that involve land-use actions that trigger requirements for local plan updates. If the final plan or project differs significantly from the review draft, a second public comment opportunity must be offered.

**RTP and MTIP Air-quality conformity:** The draft conformity determination of the RTP and MTIP and supporting documentation shall be made available for a 30-day public comment period. Written notice shall be made of the availability of this material, and the material shall be provided to anyone who requests it. Comments made during the comment period shall be made part of the final decision record. xiv

**DEIS:** The lead agency must involve participating agencies and the public in developing the DEIS purpose and need statement. Timing of the involvement is flexible,--i.e., it may take place early in the process before the statement is adopted or during the environmental review. The completed DEIS must offer a public comment opportunity. Unless the lead agency and all participating agencies agree to a longer comment period, the length of the comment period may not exceed *60 days* beginning on the day the document is published in the *Federal Register*.

#### **Recommended procedures**

**Early input on DEIS:** Input should be sought from participating agencies and the public earlier rather than later, and prior to adopting the statement of purpose and need. Although later review of purpose and need is acceptable, early involvement is strongly encouraged as it allows for any discrepancies to be addressed early in the process.

**Decisions with short timelines:** When a decision has a very short timeline over which Metro has no control, notice will be sent as soon as possible after learning of the opportunity, and the length of the comment period shall be as long as possible. *This section shall not apply to major amendments made to the RTP.* 

## 3.7 Consideration of public comments

#### **Required procedures**

**Consideration of public comment:** Decision makers will consider public comment in all major decisions related to adoption of regional transportation plans and programs. Metro will compile and respond to or summarize as appropriate, substantive comments submitted on the draft RTP, MTIP, and DEIS.

**Record of public comment:** A public comment report on major transportation plans, programs and projects will be compiled and made available to decision-makers and the public. The public comments received during formal, specified public comment periods will be archived and retained for a period of time specified by an official retention schedule that meets federal, state and regional requirements.

#### **Recommended procedures**

**Availability of public comment records:** The full text of public comments will be made available to the public in electronic formats, with hard copies provided upon request.

# 3.8 Consideration of the needs of traditionally underserved

## **Required procedures**

**Proactive consideration:** The needs of populations traditionally underserved in the transportation arena, including low-income and minority people and people with limited English proficiency, will be considered in the planning process. Metro will seek input from minority and low-income populations in developing major transportation plans and programs, including proactive recruitment for Citizen Advisory Committees and, as appropriate, for

technical or policy advisory committees that are integral to the planning process. The needs of those populations will be explicitly considered in developing those plans and programs.

**Interpreter and translator services:** Services for people with hearing impairments or limited English proficiency will be provided at any public meeting with 24-hour advance notice.

#### **Recommended procedures**

**Proactive notification and recruitment:** Recruitment notices for community members on advisory committees that are integral to transportation plan development and decision-making and notices of public involvement opportunities will be sent to media outlets that serve minority populations and those with limited English proficiency.

## 3.9 Evaluation of public involvement activities

#### Required procedures

**Activities to be evaluated:** The public involvement program associated with each major plan, program or project will be evaluated for effectiveness and include an evaluation of the outreach to underrepresented populations as defined by Title VI and Executive Order 12898 on Environmental Justice. Metro's public involvement procedures will be reviewed by FHWA and the FTA during certification reviews. Metro shall collect demographic information for major comment opportunities and public events and analyze the results at least annually.

**Timing of evaluation:** To ensure full and open access to all, Metro will review its public involvement efforts at least every four years, when the public involvement policies and procedures are reviewed and updated.

#### Recommended procedures

**Timing of evaluation:** At the close of major public involvement efforts, the success of those efforts should be evaluated for effectiveness using, for example, checklists, surveys or before and after tests. If the effort involved collection of demographic information, that information should be analyzed and the results captured in order to improve the next public involvement effort.

# 3.10 Coordination with state public involvement efforts

## **Required procedures**

**Coordination with state public involvement:** Metro will coordinate public involvement efforts with those of the Oregon Department of Transportation whenever possible. Coordination may include holding joint open houses or hearings, forming joint citizen advisory committees, or developing joint public notices.

#### **Recommended procedures**

**Joint public events:** Metro will coordinate public events with ODOT in developing the MTIP and State TIP when timelines and schedules coincide. Coordination includes issuing joint public notices, holding joint public open houses and offering joint public hearings. Regional transit agencies may also be invited to participate in open houses where transit is a key part of the plan or program.

# 3.11 Development and maintenance of a public participation policy

#### **Required procedures**

**Consultation with interested parties:** Metro will develop and update public involvement policies in consultation with interested parties as defined in the current federal transportation authorization. Interested parties as defined in SAFETEA-LU include the general public, affected public agencies, public transportation employees, private transportation providers, public transportation users, freight shippers, users of bicycle and pedestrian facilities, disabled, and others as appropriate to the plan or project.

**Policy review and updating:** Those policies will be reviewed and updated every four years or sooner if there are major changes in federal or state requirements.

#### **Recommended procedures**

**Plain language:** Policies should be succinct and clearly written in plain language, with a minimum of jargon. A glossary should be included to define unfamiliar terms.

**Numbering:** Policy elements should be numbered for easy reference.

# 3.12 Development of public involvement plans

#### Required procedures

**Public participation plans for major plans, projects and programs:** SAFETEA-LU stipulates that MPOs must develop and utilize a public participation plan prior to adopting the RTP and the MTIP. Those public participation plans must be developed in consultation with interested parties, and the public must have input. In keeping with this requirement and the requirement for early and often involvement of the public in major planning projects, Metro will develop a public involvement plan before beginning the RTP or the MTIP in consultation with interested parties. The plan will be reviewed by the Metro Committee for Citizen Involvement (MCCI) as a representative of the general public.

#### **Recommended procedures**

**Public review of plans:** Public involvement plans for major plans, programs and projects, such as the RTP, the MTIP and corridor plans and projects, should be reviewed by interested parties and the general public in addition to MCCI.

**Content of plans:** Plans should list the types of public involvement opportunities that will be offered (e.g., citizen advisory committees, workshops, open houses, comment periods and formal public hearings), when the opportunities will be offered, strategies for addressing the concerns of minority and low-income populations, and key decision points where public comment will be sought.

**Citizen Advisory Committee (CAC):** If a CAC is used, it should be recruited as early as possible in the planning process. Application and service requirements should be widely disseminated. Major stakeholders and/or geographic should be represented. Special effort should be made to recruit people who can represent the interests of minority, low-income, elderly and disabled people.

#### **GLOSSARY**

**Corridor** —A transportation corridor is a swath of land in which at least one main line for transportation, such as a road to rail line, has been built. New transport lines may be built in existing corridors to minimize pollution or supplement mobility. Corridor plans may include plans for new light rail lines, parallel arterials or multi-use paths.

**DEIS and FEIS**—Draft and Final Environmental Impact Statements required by the National Environmental Policy Act for federal government agency actions that significantly affect the quality of the human environment. The document has four parts:

- (1) statement of the Purpose and Need
- (2) description of the Affected Environment,
- (3) description of the Range of Alternatives
- (4) description of the environmental impacts of the alternatives

The lead agency is required to seek public input on the Purpose and Need statement and seek public comment on the completed DEIS, but is generally not required to seek public comment on the FEIS.

**Federal Register**—Official daily publication for rules, proposed rules, and notices of Federal agencies and organizations, as well as executive orders and other presidential documents. The *Federal Register* is published by the Office of the Federal Register, National Archives and Records Administration (NARA).

**High capacity transit (HCT)**—Public transit that has an exclusive right of way, a non-exclusive right of way or a combination and that make fewer stops, travels at higher speeds and carries more people than local service transit. Examples include light rail, commuter rail and bus rapid transit.

**Major amendment** (to the RTP or MTIP)—Changes to an RTP or MTIP that involve additions or deletions of projects or a significant change in scope of the project location or function. The addition of project details, minor elements or the adjustment of funding levels to previously approved projects or programs are not considered major amendments.

The following types of projects are *not* considered a major amendment: Bridge repair or replacement projects less than \$5 million in total cost; Preservation projects less than \$5 million on the Interstate system or less than \$2 million on the arterial system; Operations projects less than \$2 million; bicycle or pedestrian projects less than \$500,000; general planning or corridor studies less than \$200,000; appropriations for projects previously identified and approved by Metro resolution as regional priorities for federal earmarks; grants awarded through the ODOT Public Transit Division discretionary grant program; and emergency additions where imminent public safety hazard is involved. Additionally, projects that are exempt from air quality conformity analysis by federal rule or are determined to not be regionally significant for air quality purposes are not considered major amendments.

**Metropolitan Planning Organization (MPO)**—A federally mandated, state-designated transportation policy-making organization made up of representatives from local government and transportation authorities Urbanized areas with populations greater than 50,000 must have an MPO in order to receive federal transportation funding.<sup>xvi</sup>.

**Metropolitan Transportation Improvement Program (TIP)**—The federally required documentation of transportation investments scheduled for a metropolitan region during a four-year cycle. In the Portland metropolitan area, the MTIP includes federal funding for

transportation projects and programs administered by the Oregon Department of Transportation, Metro, TriMet and SMART.

**Public involvement plan**—A plan for involving key stakeholders and the general public in developing a specific, time-limited project, program, or plan. Public involvement plans identify key stakeholders, communication media, public involvement strategies and a timetable.

**Public involvement policy**—An organization's overarching public involvement guidelines, such as those in this document. In this document, the public involvement policies are distinguished from public involvement plans by their general rather than specific application.

**Regional Transportation Plan (RTP)**— A plan that MPOs are required to develop for their metropolitan area and update every four years. The plan includes policies to guide the design of the transportation system and transportation system plan that looks ahead at least 20 years. Federal regulations may refer to this as the Metropolitan Transportation Plan.

**Stakeholders**—Individuals and organizations with an interest in or who are affected by the transportation planning process. Stakeholders include federal, state, regional and local officials, jurisdictions, institutions, community groups, transit operators, freight companies, shippers, the general public. SAFETEA-LU specifically names bicycle, pedestrian and freight interests and people who have traditionally been underrepresented in the planning process as stakeholders in transportation planning process.

<sup>i</sup> SAFETEA-LU emphasizes strong planning processes and public involvement.

<sup>II</sup> Oregon's Statewide Planning Goals and Guidelines, goal 1: citizen involvement OAR 660-015-0000(1).

Title VI of the Civil Rights Act of 1964 declares that no person shall be excluded from participating in any program receiving federal assistance on the basis of race, color or national origin.

<sup>iv</sup> The Civil Rights Restoration Act of 1987 restored the broad application of the Civil Rights Act of 1964 to include the entire agency or organization that receives federal funding as well as subrecipients and contractors, 20 USC 1681.

v Executive Order 12898 on Environmental Justice requires mitigation or avoidance of actions that disproportionately and adversely affect minority and low income populations.

vi Executive Order 13166 on Limited English Proficiency requires providing access to services for people with limited English proficiency.

vii National Environmental Policy Act (NEPA) requires consideration of impacts on human environments.

viii 28 CFR 36 Americans with Disabilities Act requires government programs to be accessible to people with disabilities.

ix 23 CFR part 450, sub-part C, (i) requires a 45-day public comment period prior to adoption of public involvement process.

× 23 CFR 450.210 and 450.316 requires early and continuous public involvement.

xi FHWA/FTA Interim Policy on Public Involvement requires effective public involvement processes custom tailored to local conditions.

xii 23 CFR 771 Environmental Impact and Related Procedures requires early coordination and public involvement in project development.

xiii 23 USC 135 Provides for reasonable access to comment on proposed plans.

xiv State Conformity rule 340-252-0060 describes required consultations on air-quality determinations, including required public involvement.

xv 23 CFR part 450, subpart C, (x) addresses FHWA and FTA evaluation of the effectiveness of public involvement procedures as part of their MPO certification review.

xvi 23 USC 134 and 135 govern statewide and metropolitan transportation planning.



Clean air and clean water do not stop at city limits or county lines. Neither does the need for jobs, a thriving economy and good transportation choices for people and businesses in our region. Voters have asked Metro to help with the challenges that cross those lines and affect the 25 cities and three counties in the Portland metropolitan area.

A regional approach simply makes sense when it comes to protecting open space, caring for parks, planning for the best use of land, managing garbage disposal and increasing recycling. Metro oversees world-class facilities such as the Oregon Zoo, which contributes to conservation and education, and the Oregon Convention Center, which benefits the region's economy.

#### Metro representatives

Metro Council President – David Bragdon Metro Councilors Rod Park, District 1 Carlotta Collette, District 2 Carl Hosticka, District 3 Kathryn Harrington, District 4 Rex Burkholder, District 5 Robert Liberty, District 6

Auditor – Suzanne Flynn

www.oregon**metro.gov** 

#### Metro

600 NE Grand Ave. Portland, OR 97232-2736 503-797-1700

#### STAFF REPORT

IN CONSIDERATION OF RESOLUTION NO. 09-4069, FOR THE PURPOSE OF UPDATING THE TRANSPORTATION PLANNING PUBLIC INVOLVEMENT POLICY TO CONFORM TO PUBLIC INVOLVEMENT REQUIREMENTS IN THE CURRENT FEDERAL TRANSPORTATION AUTHORIZATION ACT

Date: July 29, 2009 Prepared by: Pat Emmerson

503-797-1551

#### **BACKGROUND**

The first Transportation Planning Public Involvement Policy was adopted by the Metro Council in July 1995, in response to new requirements in the federal transportation funding legislation. Those policies called for review and revision every three years. The last review and revision occurred in 2004. This revision was undertaken to clarify policy requirements as distinguished from recommendations; to meet enhanced public involvement requirements in the most recent transportation authorization, the Safe, Accountable, Flexible, Efficient Transportation Equity Act: A Legacy for Users (SAFETEA-LU); and to address provisions in Metro's Title VI plan that pertain to public involvement of and outreach to minorities and other groups who have been historically under-represented in transportation decision-making.

Exhibit A to the resolution incorporates revisions identified during a periodic review of the Transportation Planning Public Involvement Policy. Revisions include:

- Simplifying the policy to clearly distinguish actions that are required by state or federal law from those recommended by Metro.
- Adding language that acknowledges requirements contained in the current transportation. authorization act, SAFETEA-LU, directing staff to employ creative means to reach the public.
- Clarifying language that acknowledges requirements contained in Title VI of the 1984 Civil
  Rights Act and related executive orders, directing staff to proactively involve minority, lowincome, and people with limited English proficiency who have been historically underrepresented in the transportation planning and decision-making process.
- Eliminating language that named specific communication media to be used for notification and outreach purposes, in recognition of the fact that communication technology is changing rapidly.
- Removing the public involvement checklist for local jurisdictions from policy, but offering it as a checklist for local jurisdictions to use as the basis of a public involvement certification letter required for projects to be eligible for regional flexible funding (Attachment 1). Regional flexible funding is that portion of federal Congestion Mitigation and Air Quality/Surface Transportation Program funding that is administered in the Portland metropolitan region by Metro.

The revised Transportation Planning Public Involvement Policy was posted for a 45-day public review and comment period from May 21 to July 6, 2009. Notice of the public comment period and availability of the policy was posted on Metro's web site and distributed electronically to public affairs specialists in the cities and counties within Metro's jurisdiction, the Oregon Department of Transportation, the Federal Highway Administration, the Federal Transit Administration, and individuals and organizations on Metro's e-notification lists. The draft policy document was presented to the Metro Committee for Citizen Involvement (MCCI) for review prior to releasing it for public comment. MCCI members provided

comments on the policy, which were incorporated prior to public release of the draft. No additional comments on the draft public involvement policies were received during the comment period.

#### ANALYSIS/INFORMATION

#### **Known Opposition**

None

#### **Legal Antecedents**

Previous related Metro Council actions include:

- Metro Resolution 95-2174A, For the Purpose of Adopting Public Involvement Policies For Regional Transportation Planning and For Local Jurisdictions Submitting Projects to Metro For RTP and MTIP Consideration, adopted on July 27, 1995
- Metro Resolution 04-3450, For the Purpose of Revising the Transportation Planning Public Involvement Policy to Update the Policy and to Consolidate Metro and Local Government Standards, adopted June 10, 2004

#### **Anticipated Effects**

Improved public involvement procedures for Metro transportation planning, Metro-administered funding, and Metro-led projects; clearer public involvement expectations and improved accountability for local projects applying for federal funding that is administered by Metro.

#### **Budget Impacts**

None.

#### RECOMMENDED ACTION

Adopt Resolution 09-4069.

# Regional flexible funding call for projects Local public involvement checklist

This checklist is intended to guide local jurisdictions in the public involvement activities to be carried out on the local level for local projects to be eligible for a regional flexible funding allocation. The flexible funding allocation comes from the portion of federal Congestion Mitigation and Air Quality/Surface Transportation Program funding that is administered in the Portland metropolitan region by Metro and listed in the Metropolitan Transportation Improvement Program.

The statement that follows the checklist must be signed by the local elected body or comparable authority certifying that a public involvement process (summarized in the statement) has taken place. The signed statement must accompany regional flexible funding project application packages that are submitted to Metro.

Project sponsors should retain a file of the information on their public involvement program (shown in italic) in the event of a dispute.

#### Checklist

- 1. At the beginning of the transportation plan or program, a public involvement program was developed and applied that met the breadth and scope of the plan/program. Public participation was broad-based, with early and continuing opportunities throughout the plan/program's lifetime.
  - Keep copy of applicable public involvement plan and/or procedures.
- 2. Appropriate interested and affected groups were identified, and the list was updated as needed.
  - Maintain list of interested and affected parties.
- 3. Announced the initiation of the plan/program and solicited initial input. If the plan/ program's schedule allowed, neighborhood associations, citizen planning organizations and other interest groups were notified 45 calendar days prior to (1) the public meeting or other activity used to kick off public involvement for the plan/program; and (2) the initial decision on the scope and alternatives to be studied.

Keep descriptions of initial opportunities to involve the public and to announce the project's initiation. Keep descriptions of the tools or strategies used to attract interest and obtain initial input.

4. Provided reasonable notification of key decision points and opportunities for public involvement in the planning and programming process. Neighborhood associations, citizen planning organizations and other interest groups were notified as early as possible.

Keep examples of how the public was notified of key decision points and public involvement opportunities, including notices and dated examples. For announcements

sent by mail, document the number of persons/groups on mailing list.

5. Provided a forum for timely, accessible input throughout the lifetime of the plan/program.

Keep descriptions of opportunities for ongoing public involvement in the plan/program, including citizen advisory committees. For key public meetings, this includes the date, location and attendance.

6. Provided opportunity for input in reviewing screening and prioritization criteria.

Keep descriptions of opportunities for public involvement in reviewing screening and prioritization criteria. For key public meetings, this includes the date, location and attendance. For surveys, this includes the number received.

7. Provided opportunity for review/comment on staff recommendations.

Keep descriptions of opportunities for public review of staff recommendations. For key public meetings, this includes the date, location and attendance. For surveys, this includes the number received.

- 8. Considered and responded to public comments and questions. As appropriate, the draft documents and/or recommendations were revised based on public input.
  - Keep record of comments received and response provided.
- 9. Provided adequate notification of final adoption of the plan or program. If the plan or program's schedule allows, the local jurisdiction should notify neighborhood associations, citizen participation organizations and other interest groups 45 calendar days prior to the adoption date. A follow-up notice should be distributed prior to the event to provide more detailed information.

Keep descriptions of the notifications, including dated examples. For announcements sent by mail, keep descriptions and include number of persons/groups on mailing list.

# Regional flexible funding call for projects

# **Public involvement certification statement**

Summarize (maximum 2 pages) the key elements of the public involvement process for this plan, program or group of projects.

(project sponsor/agen summarized above.	_ cy/jurisdiction) certifies the public involvement process
(signed)	_
(date)	_

#### BEFORE THE METRO COUNCIL

FOR THE PURPOSE OF APPROVAL OF THE	)	RESOLUTION NO. 09-XXXX
SUNRISE PROJECT PREFERRED	)	
ALTERNATIVE –	)	Introduced by
I-205 TO ROCK CREEK JUNCTION		

WHEREAS, the Sunrise Corridor between I-205 and US 26 is a key component of an integrated transportation system that includes short-term and long-term improvements as well as long-range planning to meet projected growth and travel demand in Clackamas County, and;

WHEREAS, the Sunrise Corridor has been recognized for twenty years as an essential transportation connection between the Portland Metropolitan Region and destinations in central and eastern Oregon, and;

WHEREAS, the Sunrise Corridor was designated a "Project of Statewide Significance" by the Oregon Transportation Commission in 2002, recognizing that this project is needed to promote livability, improve freight flow, promote economic development, decrease congestion, and serve areas of expansion and growth, and;

WHEREAS, a Supplemental Draft Environmental Impact Statement (SDEIS) was completed in October 2008 that evaluated alternatives for construction of Unit I of the Sunrise Corridor, called the Sunrise Project from I-205 to Rock Creek Junction, in order to address existing congestion and safety issues in the OR 212/224 corridor, and to serve planned growth in Oregon's newest city, Damascus;

WHEREAS, the Supplemental Draft Environmental Impact Statement evaluated the maximum footprint needed to construct the Sunrise Project, but did not address the project's design or phasing, and;

WHEREAS, an extensive public involvement and outreach process has involved hundreds of areas residents and stakeholders including a Project Advisory Committee (PAC) consisting of citizens representing a broad range of interests, and a Policy Review Committee (PRC) consisting of representatives from Clackamas County, Happy Valley, Damascus, Metro and ODOT, in discussion of project issues; helping select a range of alternatives to study; and developing a range of evaluation criteria, and;

WHEREAS, the SDEIS and the PAC and PRC approved Preferred Alternative was reviewed by the public, and;

WHEREAS, sufficient information has been gathered on project alternatives and environmental impacts to allow an informed Preferred Alternative decision to be rendered, and;

WHEREAS, the individual projects within the Sunrise Project Preferred Alternative have been included in the update of the 2009 Regional Transportation Plan project list, and;

WHEREAS, a total of \$130 million has been committed to the Sunrise project, \$120 million from the State of Oregon, and \$10 million of federal SAFETEA- LU funds for construction, now therefore;

BE IT RESOLVED that the Metro Council approves the recommended Preferred Alternative approved by the PRC and JPACT as described in Exhibit A and shown as Figure 1, and now be it

FURTHER RESOLVED, that Metro Council has committed to support funding transportation projects within the Sunrise Project that would improve accessibility and connectivity to the Clackamas Industrial Area, in order to meet the short-term needs of businesses located in this important employment area of the County, and now be it

FURTHER RESOLVED, that Metro Council endorses the Preferred Alternative for the Sunrise Project in order to provide for current and future safety, connectivity, and capacity needs for statewide and regional travel, and community livability.

ADOPTED by the Metro Council this	day of, 2009.
	David Bragdon, Council President
Approved as to Form:	
Daniel B. Cooper, Metro Attorney	

#### Exhibit A

#### Sunrise Preferred Alternative Description

The supplemental Draft Environmental Impact Statement (SDEIS) for the Sunrise Project studied three alternatives for the horizon year 2030:

- Alternative 1, a No-Build Alternative
- Alternative 2, a Build Alternative with a midpoint interchange, and
- Alternative 3, a Build Alternative without a mid-point interchange.

Additionally, a series of design options were studied within four geographic areas along the project alignment given their tradeoffs in built and natural environmental impacts and alignment with the adopted project Purpose and Need and Goals and Objectives.

In May 2009, the project's Policy Review Committee (PRC) recommended that the Preferred Alternative for the Sunrise Project is Alternative 2 as studied in the SDEIS inclusive of specific design option choices presented in the SDEIS.

Additionally, the Preferred Alternative includes some new features in several areas, not studied as part of the SDEIS, based on stakeholder input and additional design refinement related to assessment of environmental resource avoidance and analysis of traffic performance.

The following describes the Preferred Alternative from west to east:

In the <u>I-205 Area</u>, the Preferred Alternative consists of Alternative 2 including the Lawnfield Extension and the Tolbert crossing. This section includes connecting up the existing north and south sections of the I-205 multi-use path

Based on stakeholder input and additional traffic analysis, modifications to the following features of Alternative 2 were made:

- The Sunrise Project western transition to the Milwaukie Expressway adds a third westbound through lane from Johnson Road through Webster Road and closes Lake Road with a cul-de-sac at Johnson Road.
- The Deer Creek Lane / Johnson Road connection is relocated to the west at the existing intersection.
- The Lawnfield North extension alignment is shifted to avoid impacts to the KEX site historic resource (copper ground wire mat) and other cultural and natural resources in the area between the existing Lawnfield Road and 97<sup>th</sup> Avenue.
- The additional of the Tolbert Overcrossing (Design Option A-2) to Alternative 2.
- 3<sup>rd</sup> Westbound Lane on OR 212 / 224 from I-205 to 98<sup>th</sup> Avenue with the dedicated right turn lane at 82<sup>nd</sup> Drive.
- 82<sup>nd</sup> Drive and its intersection with OR 212/224 are expanded to improve overall mobility by:
  - Restricting all left-turns at this intersection and adding a raised median both north and south of the existing intersection.

- o 82<sup>nd</sup> Drive is widened and a new signalized intersection at 82<sup>nd</sup> Drive and Clackamas Road is created to accommodate U turns including trucks.
- 82<sup>nd</sup> Drive is widened and the existing signalized intersection at 82<sup>nd</sup> Drive and the northern Fred Meyer access point is reconfigured to accommodate U turns including trucks.

#### In the *Midpoint Area*, the Preferred Alternative consists of:

- Alternative 2, the narrow diamond interchange at 122<sup>nd</sup> Avenue with a connection to OR 212/224 at 122<sup>nd</sup> Avenue.
- Design Option C-2, the southern-most alignment between the mid-point and Rock Creek interchanges -.
- The multi-use path that was planned between I-205 and the Midpoint Area will be extended along OR 212/224 to the Rock Creek interchange based on stakeholder and agency input.

#### In the **Rock Creek Junction Area**, the Preferred Alternative consists of:

- Design Option D-3, a Single Point Urban Interchange (SPUI)
- The eastern leg of the Goosehollow Drive / OR 224 intersection would be closed.
- A right-out-only access end of Orchard View Lane to northbound OR 224 will be created from the as an access mitigation measure.
- A 162<sup>nd</sup> Avenue connection to OR 212 will be created at the NE corner of the Orchard Lake neighborhood as an access mitigation measure.
- Existing OR 212 will become a cul-de-sac just east of 162<sup>nd</sup> Avenue.
- The Sunrise Project eastern transition reconnects with OR 212 east of the 172<sup>nd</sup> Intersection with OR 212.
- The Sunrise Project southern transition reconnects with OR 224 at Eckert Lane

#### STAFF REPORT

IN CONSIDERATION OF RESOLUTION NO. 09-XXXX , FOR THE PURPOSE OF APPROVAL OF THE SUNRISE PROJECT PREFERRED ALTERNATIVE – I-205 TO ROCK CREEK JUNCTION

Date: September 25, 2009 Prepared by: Tim Collins

Phone: 503-797-1762

#### BACKGROUND

The supplemental Draft Environmental Impact Statement (SDEIS) for the Sunrise Project studied three alternatives for the horizon year 2030: (1) a No-Build Alternative, (2) Build Alternative 2 including a midpoint interchange, and (3) Build Alternative 3- differing from Build alternative 2 only in not providing a mid-point interchange. Additionally, a series of design options were studied within four geographic areas along the project alignment given their tradeoffs in built and natural environmental impacts and alignment with the adopted project Purpose and Need and Goals and Objectives. During the public comment period last fall nearly 190 people, organization and Agencies commented on the Sunrise Project SDEIS. Of those who stated their preference for an alternative almost 90% favored Alternative 2 with a midpoint interchange. Many people had questions and concerns about impacts to private property, business and neighborhood access, wetlands and wildlife habitat. Other comments not related to the alternatives were on items such as timing and funding.

In July 2009, the project's Policy Review Committee (PRC) recommended that the Preferred Alternative for the Sunrise Project is Alternative 2 as studied in the Supplemental Draft Environmental Impact Statement (SDEIS) with specific design option choices presented in the SDEIS. Additionally, the Preferred Alternative includes some new features in several areas, not studied as part of the SDEIS, based on stakeholder input and additional design refinement related to assessment of environmental resource avoidance and analysis of traffic performance.

#### **Preferred Alternative**

Figure 1 shows the preferred alternative as adopted by the Sunrise Project Policy Review Committee in July 2009.

The following describes the Preferred Alternative from west to east:

In the <u>I-205 Area</u>, the Preferred Alternative consists of Alternative 2 including the Lawnfield Extension and the Tolbert crossing. This section includes connecting up the existing north and south sections of the I-205 multi-use path

Based on stakeholder input and additional traffic analysis, modifications to the following features of Alternative 2 were made:

- The preferred alternatives adds a third westbound through lane on Highway 224 (Milwaukie Expressway) from I-205 through Webster Road;
- 3rd Westbound Lane on OR 212 / 224 from I-205 to 98th Avenue with the dedicated right turn lane at 82nd Drive.
- 82nd Drive and its intersection with OR 212/224 are expanded to improve overall mobility by:
  - Restricting all left-turns at this intersection and adding a raised median both north and south of the existing intersection.

- o 82nd Drive is widened and a new signalized intersection at 82nd Drive and Clackamas Road is created to accommodate U-Turns including trucks.
- 82nd Drive is widened and the existing signalized intersection at 82nd Drive and the northern Fred Meyer access point is reconfigured to accommodate U-Turns including trucks.
- The Lawnfield extension alignment shifts eastward to avoid impacts to the copper matting of the KEX site.

In the <u>Midpoint Area</u>, Alternative 2 includes the diamond interchange at  $122^{nd}$  Avenue and the southernmost alignment between the mid-point and Rock Creek interchanges. Based on stakeholder and agency input, the multi-use path that was planned between I-205 and the Midpoint Area was extended to the Rock Creek interchange.

In the <u>Rock Creek Junction Area</u>, the single-point Rock Creek interchange was selected as part of the preferred alternative. Additionally, the following features are included:

- The Goosehollow Drive leg of the OR 224 intersection would be closed and traffic would be alternatively served by a new right-out-only access at Orchard View Lane.
- 162<sup>nd</sup> /Highway-212 intersection was expanded to include a south approach to provide access into this neighborhood
- Extend 162<sup>nd</sup> Avenue north to Rock Creek Boulevard

#### **Sunrise Project Phasing Plan**

The Sunrise Project PRC also directed staff to develop a phasing plan for construction of the Sunrise Project. The Phasing Plan is not part of the SDEIS process. Phasing will allow coordination of local projects with the Sunrise project to best meet transportation and land use needs when the improvement is required. In addition, phasing will allow consideration of current policy directives and operability as funding becomes available.

The project estimate cost is \$1.3 to \$1.6 billion. Currently \$130 million is available for phase 1. The PRC asked for a CIP list of phase-able project that are needed within the next ten years. The selection of the project(s) would support three major land use objectives:

- 1. Viability of the existing industrial area
- 2. Access to new industrial areas
- 3. East/west through capacity to support planned growth in Damascus

The Sunrise Project Preferred Alternative is the basis of the plan consists of 36 discrete projects which organized as near term projects and long term projects.

The Following is the list of the Near Term Projects (No particular order).

- Lawnfield Road realignment
- Tolbert Road overcrossing
- Third west bound lane on Highway-212/224 at 82nd
- 82nd Drive improvements
- 162nd Ave. extension north and south
- Sunrise Mainline I-205 to 122nd 4 lanes
- Clackamas/I-205 interchange improvements
- Multi-use path I-205 to 122nd

- Milwaukie Expressway (OR 224) improvements
- Preliminary engineering that includes I-205 interchange design and the entire Sunrise mainline project
- I-205 multi-use path completion through interchange
- Right-of-way for rest of the Sunrise mainline project

The selection of the first project is still being discussed with a decision on the phase 1 projects being done by the time the FEIS is completed.

# **Sunrise Project Schedule**

Release SDEIS, public comment period and hearing	Fall 2008
Refine designs, focus on interchange areas, develop preferred alternative and phasing plan	Spring 2009
Committees select preferred alternative	Summer 2009
Agency discussions on phasing	Ongoing
Sunrise IAMPs to OTC for adoption	Spring 2010
Final EIS and Record of Decision from FHWA	Summer 2010
Earliest anticipated construction start	Yr 2012-2014

#### **ANALYSIS/INFORMATION**


- 1. Known Opposition Some residential areas adjacent to alignment will be impacted by the noise.
- 2. **Legal Antecedents** This project follows the federal National Environmental Policy Act (NEPA) processes.
- 3. **Anticipated Effects** Adoption of the preferred alternative will allow the project to move forward to develop a Final Environmental Impact statement.
- 4. **Budget Impacts** non known

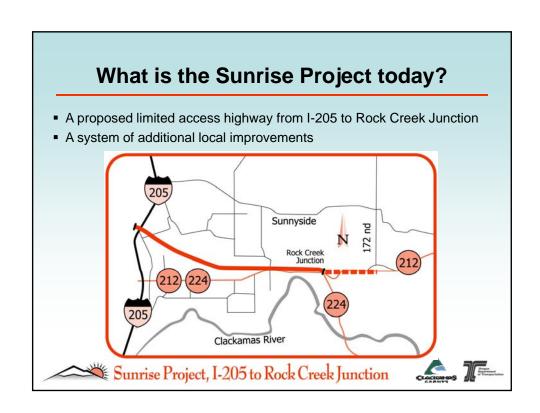
#### RECOMMENDED ACTION

Metro Council endorse the Preferred Alternative for the Sunrise Project in ordered to provide for current and future safety, connectivity, and capacity needs for statewide and regional travel, and community livability.



SUNRISE PROJECT PREFERRED ALTERNATIVE





# Why this project?

# One of Northwest's most important distribution centers (25,000 jobs)

## One of the most congested areas in Oregon

(TODAY - truckers report frequent delays of 20 to 45 minutes for 2 to 3 mile section)  $\,$ 

#### Safety

(Nearly 560 crashes reported from 1998 to 2002; over 40% involved injuries)

#### Growth

(Study area is forecasted to experience up to 100% growth in number of households and jobs by 2030)



Sunrise Project, I-205 to Rock Creek Junction





#### **Committees Recommend Preferred Alternative**

**Build Alternative with a midpoint interchange** (diamond interchange at 122<sup>nd</sup>):

- Most consistent with project purpose and goals
- Provides important access to core of Clackamas Industrial Area (middle of project area)
- Provides faster travel times to industrial area
- Provides redundant access and emergency response access
- Provides congestion relief to nearby parallel roadways



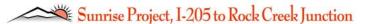




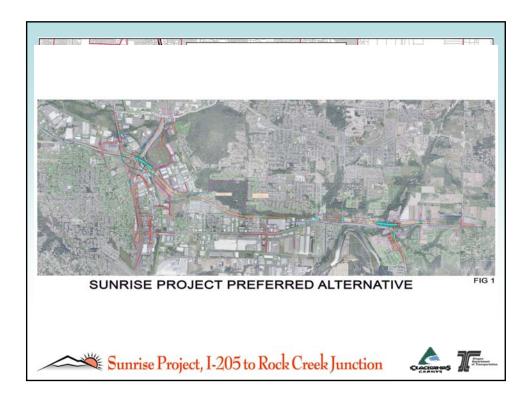
# **Recommend Preferred Alternative (cont.)**

#### Other elements:

- Lawnfield extension and Tolbert crossing
- Southern alignment east of the midpoint interchange
- Single-point Rock Creek interchange
- Johnson Road/Milwaukie Expressway area improvements
- Additional OR 212/82<sup>nd</sup> Dr. intersection improvements
   No left turns with u-turns and 3<sup>rd</sup> westbound lane
- multi-use path from I-205 to Rock Creek interchange







# **Project Cost and Funding**

- Estimated project cost: \$1.3 1.6 billion
- Project will need to be constructed in phases and funded from multiple sources
- Current funding: \$130 million
  - SAFETEA-LU federal reauthorization earmark (\$10M)
  - ODOT OTIA III (\$20M)
  - HB-2001(\$100m)





# The project will need to be phased.

Phasing will support three major land use objectives:

- 1. Viability of the existing industrial area
- 2. Access to new industrial areas
- East/west through capacity to support planned growth in Damascus

Phasing will allow coordination of local projects with the Sunrise project to best meet transportation and land use needs.

Phasing will allow consideration of current policy directives and operability as funding becomes available.







# PRC Agreed Menu of Projects for the Near Term (~10 years)

(No particular order)

- Lawnfield road realignment
- Tolbert Road overcrossing
- Third west bound lane on Highway-212/224 at 82nd
- 82<sup>nd</sup> Drive improvements
- 162<sup>nd</sup> Ave. extension north and south
- Sunrise Mainline I-205 to 122nd 4 lanes
- Clackamas/I-205 interchange
- Multi-use path I-205 to 122nd
- Milwaukie Expressway improvements
- Preliminary engineering that includes I-205 interchange design and entire mainline
- I-205 multi-use path completion through interchange
- Right-of-way for rest of mainline



Sunrise Project, I-205 to Rock Creek Junction





# **Schedule**

Release SDEIS, public comment period and hearing	Fall 2008
Refine designs, focus on interchange areas, develop preferred alternative and phasing plan	Spring 2009
Committees select preferred alternative	Summer 2009
Agency discussions on phasing	Ongoing
Sunrise IAMPs to OTC for adoption	Fall 2009
Final EIS and Record of Decision from FHWA	Winter 2009/10
Earliest anticipated construction start	Not yet known







# **Questions & Discussion**























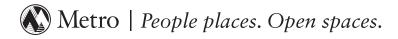


# MAKING THE GREATEST PLACE

# Strategies for a sustainable and prosperous region

A report from **Metro's Chief Operating Officer** 

**September 15, 2009** 





Dear Friend,

After four years of study, analysis, number crunching and hard work with our local government partners – and people like you from around the region – I am pleased to provide you with a comprehensive set of proposed strategies for creating a sustainable and prosperous region.

This document contains a brief overview, with a summary of recommendations located on pages 14 and 15 For more detailed information, including supporting documents and appendices, visit www.oregonmetro.gov/greatestplace.

I want to stress that these are *recommendations* from Metro's staff – not decisions. They are intended to spark conversation and promote dialogue to inform future decisions by the Metro Council and other elected officials around the region.

One of the primary reasons our region is successful is because Metro does not make decisions or plan in a vacuum. Instead, we work with our local partners and the region's residents to achieve the outcomes we value as a community. Those outcomes include preserving our urban growth boundary to protect farmland, forestland and outdoor recreation opportunities while ensuring we have enough land to accommodate new residents and businesses for at least the next 20 years; making the most of our existing roads, sidewalks, sewers, parks, schools, and other public investments; and, perhaps most importantly, doing everything we can to ensure there are enough good jobs for the people who are here now and those who will come.

As Metro's chief operating officer, I present these recommendations to you and invite you to voice your opinion. Each of us bears responsibility for helping make our region the greatest place it can be.

The Metro Council and all the elected policymakers from our region look forward to hearing from you.

Sincerely,

Michael Jordan

Metro Chief Operating Officer

Muchael Jordan



# INVESTING IN OUR FUTURE

These are difficult times in our nation and our state. Unemployment is high, trust in traditional institutions is low, and an unprecedented array of challenges loom over our future.

Yet even in the face of extraordinary economic difficulties, the people of the greater Portland metropolitan region remain optimistic. We value the exceptional quality of life that is supported both by our unmatched natural setting and by the creativity and civic spirit that have enabled us to build lively communities throughout our region. We understand that in the long run, our livability provides a competitive advantage that allows us to attract and keep a talented work force and cutting-edge employers.

We also understand that while the place we call home is the envy of people across the nation, we face both local and global changes that will require us to do better.

The people of the region expect leadership that respects our common values and builds upon the legacy we have inherited. We deserve government that is careful with our money, responsive to our needs and sensitive to the challenges we face.

The city and county governments of the region reflect the aspirations of the people they serve. They want to cultivate great communities that can thrive in a changing world. Their relationship with their residents is direct and immediate, and when times are tough they get squeezed between budget cuts and increased demand for services. They expect their regional government to be a partner in serving their communities.

# a high quality of life

## 80

Eighty percent of residents of the Portland metropolitan region mention the environment when asked what they enjoy most about the quality of life in the region.

## 83

Eighty-three percent of residents believe that land use regulations are an essential tool to protect the region's quality of life.

#### 83

Eighty-three percent of residents agree that maintaining the region's quality of life will bring jobs to the region. It is in this spirit of innovation, partnership and service that I offer my recommendations for the next phase of our efforts to make this region the greatest place it can be.

These recommendations have many elements, but they revolve around a single imperative: we must invest in our communities to secure the future the people of the region desire. This means we must invest existing dollars strategically; focus our investments for maximum impact; elevate our level of overall investment; and deploy our public resources in a way that supports private investment. Only if we do all of these things can we ensure a strong economy, a healthy environment and communities that serve the needs of all.

We must invest in our communities to secure the future the people of the region desire.

# Investing in public priorities

Specifically, I recommend that we invest in ways that:

Focus our growth in city and town centers and main streets within the current urban growth boundary to the greatest extent possible – to preserve farms, forests and natural areas outside the boundary while protecting single-family neighborhoods within our existing communities.

#### Repair and maintain our existing public works and community assets

- roads, water and sewer lines, schools, parks and public places - to get the most out of what we already have, bring increased vitality to our communities and create a solid foundation for meeting the needs of the future.

Protect and create good jobs for the people who live here now, and those who will come.



# thriving, compact communities

# 15,000

There are 15,000 acres of vacant, buildable land within the urban growth boundary, a combined area roughly 35 times the size of downtown Portland.

# 95

In the last ten years, almost 95 percent of all new residential development occurred inside the original 1979 urban growth boundary.

## 33

In a nationwide study, compact communities were shown to reduce average driving by as much as 33 percent.

# WHERE WE'VE BEEN AND WHAT WE'VE LEARNED

Fortunately, we are not starting from scratch. For years, the Portland region has been widely celebrated for its dedication to planning for the future. Our successes are well-known and defy national trends:



By accommodating rapid growth while limiting expansion of the urban growth boundary, we have reaped many benefits. Unlike most communities nationwide, we are consuming land at a rate less than our rate of population growth. Our efficient use of urban land protects valuable farms, forests and natural areas, makes our communities more vibrant, reduces the region's carbon footprint, and saves both public and private dollars.



By increasing travel choices, we have made it possible for people to meet their needs while driving less. Our transit use and biking are increasing much faster than our population, and compact growth has helped to shorten trips and make our communities more walkable. As a result, while the average American drives more miles every year, the average amount each of us drives has been declining for more than a decade. Because we are able to drive less, more than \$1 billion a year remains in our pockets, most of which returns to our regional economy.



We have acted to protect our region's natural heritage. By purchasing thousands of acres of natural areas with voter-approved funds, we are protecting and restoring wildlife habitat and water quality and enhancing access to nature for current and future residents. Now a broad coalition of public, private and nonprofit partners is working to link the region's parks, trails and natural areas into a seamless system that makes the experience of the outdoors more accessible to all.



We have cleaned up our air and stabilized our greenhouse gas emissions. Portland's air quality violations have declined from 180 days a year in the 1960s to zero today. While greenhouse gas emissions nationwide have increased by 17 percent since 1990, in Portland and surrounding Multnomah County they have declined by 0.7 percent.

The bottom line is that we've created a place where people want to live. Longtime residents fiercely defend the livability of their communities, and our excellent quality of life continues to attract new residents, including members of the highly sought-after cohort of educated young adults – even during the current economic downturn.

But patting ourselves on the back will only take us so far. Yes, our long-range plan, the 2040 Growth Concept (see box, page 6), enjoys local support and national admiration and our planning expertise gives us a leg up on many other urban regions. But a decade and a half after the adoption of our long-range plan, we have yet to fully achieve our regional vision. We have reached a point where planning alone will not suffice.

Put bluntly, the tools of the past are not enough to address the increasingly complex challenges of the future.



#### For example:

Our population is growing and changing. Within 25 years, we can expect to be joined by one million new neighbors – a much faster rate of growth than was forecast when the region developed its long-range plan. We are becoming more diverse, we are growing older, our household size is shrinking and there is a growing gulf between haves and have-nots.









We are failing to maintain our existing public facilities, and can't afford the investments we need to protect our livability as we grow. Meanwhile, the costs of providing, maintaining, and replacing pipes, pavement, parks and other public facilities and services are skyrocketing, even as traditional sources of funding – including federal dollars that have financed much of the region's infrastructure – are drying up.



# public assets and investments

27

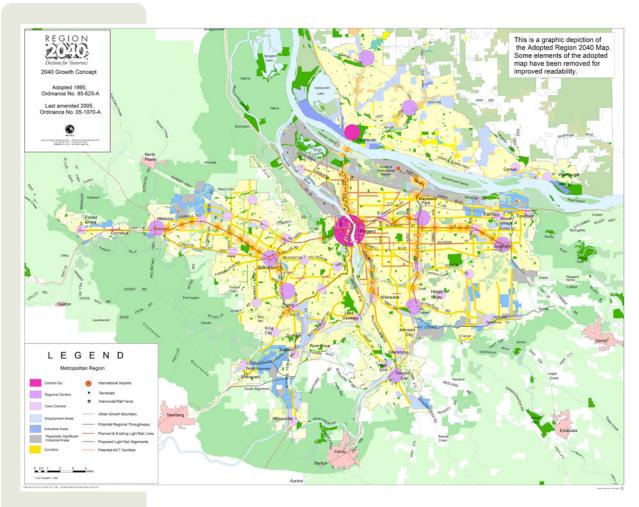
Since 1965, government spending on transportation, sewers and water systems has declined from 39 cents to 25 cents for every dollar spent on private residential construction.

# 10 billion

Our region will need approximately \$10 billion during the next few decades just to repair and rebuild our existing infrastructure. To meet the demands of anticipated growth in jobs and housing in the region through 2035, we will need as much as \$31 billion in additional funding.

# 8th place

Oregon ranks last in total auto taxes collected compared with other Western states (Arizona, California, Idaho, Montana, Nevada, Washington and Utah).



# greenspaces

# 8,100

Acres purchased by Metro through bond funds approved by voters in 1995. Thousands more acres will be purchased by Metro through a second bond measure approved by voters in 2006.

# 8,000

Based on population projections, the region will likely need 5,000 acres of urban parks and 8,000 additional acres of open space by 2035. **The 2040 Growth Concept** – In 1995, the Metro Council adopted the 2040 Growth Concept, a long-range plan designed with the participation of thousands of Oregonians. This innovative blueprint for the future acknowledges population growth as a fact of life, but expresses the region's intent to incorporate growth within existing urban areas as much as possible and expand the urban growth boundary only when necessary.

Implicit in the plan is the understanding that compact development is more sustainable, more livable and more fiscally responsible than low-density sprawl, and will reduce the region's carbon footprint.



Our fragmented governance structures and antiquated public finance systems frustrate our ability to deliver on our regional development goals. Many areas of the region are served by a hodgepodge of local governments and service providers whose jurisdictions are often artifacts of history that do not coincide with current community boundaries, infrastructure capacity or demand. This situation raises questions of equity and hampers coordination of regional development.



Our economy is globalizing, greening and changing in other ways we cannot anticipate. Our region's status as both a hub for domestic commerce and a gateway for international trade provides tremendous benefits but also makes us highly vulnerable to global economic changes. We are also rapidly becoming an international epicenter of the movement toward a sustainable economy. While these and other factors confound our ability to predict the character of future employment, it is clear that the future will not look like the past.

Energy instability and climate change require us to rethink everything – from where we live to where we get our food to how we get around. Even though our region is a national leader in stabilizing carbon emissions, our current efforts fall far short of what is needed to meet carbon reduction targets established in state law.

In the face of these and other challenges, we will need to be smarter, work harder and dig deeper to achieve the aspirations of our communities and truly realize our regional vision. Now is the time to adopt new approaches that will enable us to maintain and improve our communities, protect our urban growth boundary and our natural environment, and support a strong economy that benefits all of the people of our growing region.

# jobs and the economy

1.0 to 1.3

The region must plan for between 1.0 and 1.3 million total jobs by 2030.

71

71 percent of the Portland region's largest employers originated here.

10,000

There are nearly 10,000 acres of vacant employment land inside the UGB and thousands more acres of dilapidated, contaminated and underutilized employment sites.

# getting from here to there

70

More than 70 percent of the region's residents live within 1/4 mile of public transit.

34

Transportation activities are the second largest source of greenhouse gases in the state, accounting for approximately 34 percent of the state's carbon dioxide emissions.

# 100 million

Commuters here spend 100 million fewer hours per year getting to work compared with the 33 other largest metro areas in the nation. People here are twice as likely to use transit and seven times as likely to bike than other large metro areas, leaving more room on the road for moving goods and freight.

# \$1.1 billion

The region's shorter commute translates into \$1.1 billion in savings on transportation costs, most of which is reinvested in the local economy.



# Meeting the challenge: MAKING THE GREATEST PLACE

For all of these reasons, the region has been working for four years to develop a new, integrated approach to guiding the growth and development of our communities.

This new approach builds on the strong foundation of the 2040 Growth Concept, which calls for focusing development in city and town centers, along transportation corridors and near employment areas. But while that plan reflects a regional agreement about what we want the future to look like, the new approach – known as "Making the Greatest Place" – represents a concerted effort to decide how we are going to get there. It responds to new challenges with new tools and marks a renewed commitment to making this region the greatest place to live, work, learn and play.



In September 2005, the region's leaders received a wake-up call: a forecast that more than one million more people would live here within 25 years. This dose of reality stimulated a burst of activity region-wide that will culminate during the coming year in a series of major decisions that will change the way we tackle the challenges – and seize the opportunities – that come with growth.

## Since 2005, the region has:

**Embraced** a comprehensive new definition of the attributes that comprise successful communities (see box).

**Completed** the "Shape of the Region" study, which evaluated the importance of land outside the urban growth boundary for agriculture, forestry and

the protection of natural landscape features, and identified the common attributes of great communities

**Collaborated** to obtain legislative authority to jointly establish urban and rural reserves directing where the region will and will not grow over the next 40 to 50 years

**Required** major construction projects to support planning for the development of areas included in the urban growth boundary

**Analyzed** the region's long-term need to increase public investments in infrastructure

**Undertaken** a new, outcome-oriented approach to transportation planning

**Endorsed** a long-term plan to expand the region's high-capacity transit system

**Initiated** a conversation about the local aspirations of communities throughout the region

**Begun** to integrate the imperative to reduce carbon pollution into our land use and transportation plans

**Developed** and refined a series of "scenarios" to illustrate the implications of various land use and investment choices

**Produced** 20- and 50- year population and employment range forecasts that illustrate the need to make decisions in the face of uncertainty

**Generated** an analysis of the capacity of the current urban growth boundary to accommodate growth while anticipating potential changes in both policy and market behavior

# Attributes of great communities: The region's desired outcomes

The "Making the Greatest Place" initiative represents a renewed effort to attain objectives the region has long sought to achieve. However, policy documents of the past often focused on strategies (e.g., "compact urban form") rather than on the actual outcomes that are important to people's lives.

In 2008, the region agreed on a set of desired outcomes that not only reflect what really matters to the citizens of the region, but also may be used to develop benchmarks against which we can measure our progress toward creating great communities. It is these outcomes that this recommendation is designed to achieve:

**Vibrant communities** – People live and work in vibrant communities where they can choose to walk for pleasure and to meet their everyday needs.

**Economic prosperity** – Current and future residents benefit from the region's sustained economic competitiveness and prosperity.

**Safe and reliable transportation** – People have safe and reliable transportation choices that enhance their quality of life.

**Leadership on climate change** – The region is a leader in minimizing contributions to global warming.

**Clean air and water** – Current and future generations enjoy clean air, clean water, and healthy ecosystems.

**Equity** – The benefits and burdens of growth and change are distributed equitably.





## **Guiding principles**

All of this work has contributed to the emergence of a common understanding of what we need to do to realize our shared vision. We have learned that "making the greatest place" will require many actions by many players. Now we begin the task of weaving together these different threads to strengthen the fabric of our existing and future communities.

In developing these recommendations, I have been guided by several key principles that have emerged from the conversations in which the region has been engaged for the last four years:

Focus on outcomes. Our actions should be specifically designed to achieve six desired outcomes that matter to the people of the region: vibrant communities, economic prosperity, safe and reliable transportation choices, clean air and water, reduced contributions to global warming, and fair distribution of the benefits and burdens of growth.

Move from "what" to "how." Having agreed on what we are trying to achieve, we must accelerate the fundamental shift in emphasis from developing a vision of the future to making the vision we have already embraced a reality.

Minimize risk. Even with Metro's tremendous forecasting capabilities, the future remains uncertain. We should act based on the best available information, but in ways that leave future generations the flexibility to make adjustments if our assumptions are wrong.



Don't chase numbers. We need to devote our energy to creating great communities. We can't allow ourselves to get bogged down in a numbers game where we squabble about how many dwelling units can fit on the head of a pin.

Work together. We have come this far because of our history of public involvement and collaborative governance. Future success will require us to forge new partnerships and will entail a range of highly interdependent decisions and actions by many players beyond Metro – chiefly city and county governments, but also other public agencies and the private sector.

1,450,000 residents living within the urban growth boundary
65,600 businesses
33,229 acres of public parks and natural areas
830 miles of rivers and streams
25 cities
3 counties
1 region

Some people want to live in the suburbs and feel strongly that their quality of life, their American dream, is a house and a yard and a fence. Others want to live in a vital city where they're a regular at the coffee shop down the street. It's not that one is better than the other, but it is a fact that within this region, you can choose either, and that's what we're trying to achieve – not that everyone chooses the same, but that people can find what they want.

— Ethan Seltzer, director, Toulan School of Urban Studies and Planning, Portland State University



# RECOMMENDATIONS



Today, I am recommending the following three categories of actions:

Make the most of what we have. Our top priority must be to improve the quality of life for the people who live here now by investing in our existing communities. We should leverage previous investments, rebuild dilapidated buildings and decaying infrastructure, revitalize town and city centers and maintain community assets before taking care of people who are not here yet.



Protect our urban growth boundary. Second, by leveraging both strategic investment and innovative policies, we should accommodate most of our population growth in our existing communities rather than by adding large amounts of farm and forest land to the boundary at the edge of the region.

Walk our talk. Finally, to ensure that our actions and investments are responsive to the values and priorities of the region's residents, we must develop and adopt performance targets specifically based upon the region's desired outcomes, and use those targets to hold ourselves accountable for achieving those outcomes.

My specific recommendations, which are summarized on pages 14 and 15 and detailed in Section 2 of this report, represent the integration of several policy areas that, until now, have been considered in discrete processes, sometimes with conflicting results. During the last four years, the region has explored the linkages among various policy "streams" and the ways they inform each other. This recommendation represents the "confluence" of those various streams into a coordinated strategy.

It is important to remember that this document does not represent a *decision* by anyone; it is a set of *recommendations* that are intended to invite, and give focus to, the regional conversation that will ensue. And once these recommendations have been acted upon by the decision makers of the region, we will not be finished. Many questions will remain, but the choices we make today will determine the choices we are able to make in the future.



# integrating habitats and greenspaces

#### 64

Sixty-four percent of metro area residents live within 1/4 mile of a public park, greenspace or regional trail. Ninety-seven percent of Boston's children live within 1/4 mile of a park.

#### 53

Approximately 53 percent of the region's park land and 60 percent of land within 50 feet of streams and wetlands are deforested.

#### 10

About 10 percent of the region's floodplains are developed, substantially degrading ground and stream water quality.

# Strategies for a sustainable and prosperous region

1

# MAKE THE MOST OF WHAT WE HAVE Invest to maintain and improve our existing communities.

By December, 2010, adopt an integrated regional investment strategy focused on revitalizing our downtowns, main streets and employment areas consistent with the 2040 Growth Concept.

**Place** the highest priority on maintaining the public investments we have already made, including our roads, sidewalks, water and sewer lines, and parks.

**Reuse** and revitalize dilapidated buildings, vacant and under-used lots, and decaying infrastructure in already developed areas, accommodating growth within the urban growth boundary and bringing increased economic activity to those areas.

**Get more** for the public's money by ensuring that regional investments are coordinated with each other, and with the goals and investments of local communities.

**Leverage** private investment through strategic coordination of public investments with the private sector.

**Protect** existing residential neighborhoods by focusing new residential and commercial development in downtowns and along main streets.

**Consider** the natural environment, personal and public costs, individual and regional equity, and health in all of our investment decisions.

**Identify** local and regional actions needed to pursue new sources of funding to maintain and improve existing communities, accommodate growth and create favorable conditions for job creation within the UGB.

Make transportation investments that increase safe, affordable and convenient travel options for everyone and help the region's businesses and industry remain competitive.

**Get the most** out of the transportation system we already have by:

- Repairing and maintaining our existing roads, bridges, public transit and bicycle and pedestrian facilities
- Employing market incentives and pricing strategies to use our transportation system as efficiently as possible.
- Investing in smart technological solutions to reduce and manage congestion.

**Attract** and retain businesses and family-wage jobs through strategic investments in roads and transit as well as critical air, marine and freight rail facilities.

**Increase** transportation choices, protect air quality, and reduce congestion by accelerating development of transit, biking and walking facilities.

**Maintain** compact communities that allow for more cost-effective transportation investments and make it easier for residents to perform the tasks of their day-to-day lives.

## PROTECT OUR URBAN GROWTH BOUNDARY

To the maximum extent possible, ensure that growth is accommodated within the existing boundary.

Manage the urban growth boundary to protect farm and forest land, support a strong economy, and maintain and create great communities.

**Accommodate** most growth through investment within the existing UGB.

**Use** land inside the boundary more efficiently to reduce residents' transportation costs, get the most from our public investments, and limit unnecessary urban expansion into farmland, forest land and natural areas.

**Support** job creation and economic opportunity and enhance development in existing communities by making strategic UGB expansions as needed to take advantage of real opportunities to attract key employers.

**Protect** the region's industrial land supply from conversion to non-industrial uses and improve and protect access to major industrial areas.

**Require** rigorous urban and financial planning prior to UGB expansion to address land use, infrastructure, and governance issues.

**Protect** farms, forests and natural areas outside the boundary.

#### Use urban and rural reserves to achieve the region's long-term goals.

**Designate** urban reserves based on successful implementation of Strategy 1 calling for strong investment within existing communities, where most growth will occur.

**Establish** urban reserves in areas that will:

- Strengthen and complement existing downtowns, main streets and employment areas.
- Protect the agricultural industry from the impacts of urban development.
- Support good jobs and a healthy economy by facilitating addition of industrial land to the urban growth boundary when needed.
- Use less land and less carbon and offer citizens more economical living choices.

**Designate** rural reserves to provide long-term protection for the agriculture and forest industries and for important natural landscape features.

Prepare for and support private investment in efficient development through greater use of existing zoning strategies and financial incentives.

**Use** existing financial incentives more aggressively and creatively to help local communities achieve their aspirations for their downtowns, main streets and employment areas.

**Encourage** innovative approaches to zoning to encourage development of downtowns and town centers, make transportation corridors ready for high capacity transit, and protect industrial land for industrial use.

3

#### WALK OUR TALK

Be accountable for our actions and responsible with the public's money.

**Ensure** that public investments are consistent with the public's values and priorities.

**Develop** and adopt performance targets specifically based on the region's desired outcomes.

**Measure** our performance against these targets.

**Adapt** our policies and investment strategies based on what we learn.

**Hold** ourselves accountable to achieving the region's desired outcomes.



# FULFILLING THE PROMISE OF OUR REGION

For longer than we can remember, this special place has nourished the bodies and the souls of the people lucky enough to have found their way here. The abundance and splendor in our common backyard inspire not just awe, but action, as the land invites us to engage with it in myriad ways.

Our relationship with our surroundings remains at the heart of every resident's experience of life in this evolving region. Today, we enjoy not only the richness of our natural endowment, but also the dynamic communities we have built upon its foundation.

We have been entrusted with this wondrous place at a critical time. Residents of this region have always confronted challenges that tested their resourcefulness and commitment, and we are the beneficiaries of wise decisions made in the face of change by those who came before us. Now we bear the responsibility of carrying forward the legacy of courageous innovation that we have inherited.

However, the changes we face today are unprecedented in their magnitude and complexity. Paradoxically, clinging to our past – or even to things as they are – imperils our future; if we fail to act decisively in anticipation of the upheavals on the horizon, we will squander the opportunities that come with change, and risk losing the very nature of this region.

The decisions we make today will have profound consequences, not only for our descendents but for the land itself, as well as its waters, its wildlife and the very air we breathe. Luckily, the people of this region have the smarts, the guts and the dedication to chart a new and successful course.

Together, we can continue to fulfill the promise of this place.

# Section 2 | Recommendations

## STRATEGIES FOR A SUSTAINABLE AND PROSPEROUS REGION

## A report from Metro's Chief Operating Officer

For the last four years, public officials from throughout the Portland metropolitan area have worked hard to lay the groundwork for major decisions about the future of the region. Together, Metro and its local partners have analyzed past performance and current trends, looked into the future, developed a range of policy alternatives, and sought advice from citizens. We established a set of six outcomes that matter to residents of the region, posed optional courses of action, and studied the contributions of these actions toward the desired outcomes.

We have come to understand that *Making the Greatest Place* will require many actions by many players, coordinated to take full advantage of everyone's efforts and to wring the most public value from the public's dollars. Now we have reached the point at which we must lay some proposals on the regional "table" to allow us to see the whole and how its parts might fit together.

As noted in the previous section, the set of strategies and actions proposed here brings together several strands of policy in order to maintain and improve our existing communities, protect the urban growth boundary and support prosperous economy. This recommendation is intended to set the stage for discussion among the people of the region about the choices we face.

#### SETTING THE STAGE FOR MAKING THE GREATEST PLACE

## Knowing where we're going – the region's desired outcomes

The region has long agreed on its vision of the future, and the people who live here have remained remarkably consistent in their commitment to the values that underlie that vision, as expressed in the 2040 Growth Concept. In the summer of 2008, the region agreed that our planning efforts should start by defining in clear and simple terms the outcomes that residents tell us they want. To that end, the Metro Council and our regional partners in local government adopted the six desired outcomes described in Section 1 of this recommendation to guide our regional planning for the future. Briefly, those outcomes are:

- Vibrant and walkable communities
- Economic competitiveness and prosperity
- Safe and reliable transportation choices
- Leadership in addressing climate change
- Clean air, clean water and healthy ecosystems
- Equitable distribution of the benefits and burdens of growth

## Growth forecast – How many people and jobs are we expecting?

With these outcomes in mind, we began the process of developing an integrated regional development strategy with a growth forecast. State law requires Metro to provide sufficient capacity to accommodate the growth in population and employment expected in the next 20 years. To do that, we need to know how many people and jobs to plan for.

The current growth forecast departs from past practice in two ways:

- Taking advantage of an opportunity provided by the Oregon Legislature, the Metro Council decided to look farther into the future 50 years to support the designation of "rural reserves" for long-term protection of farms, forests and natural areas, as well as "urban reserves" to identify long-term opportunities for urban expansion (see pages 25-28).
- Acknowledging the uncertainties inherent in long-term forecasting, the Council requested a range of possible growth scenarios rather than a single estimated number of people and of jobs ("point forecast"). The range forecast allows the region to focus less on "chasing numbers" and more on how best to achieve our desired outcomes and create jobs and great communities.

In May, 2008, Metro published the "2005-2060 REGIONAL POPULATION AND EMPLOYMENT FORECAST." The forecast predicts likely ranges in the numbers of people and jobs in the region to the year 2030 (to fulfill the state's 20-year capacity requirement), and also to the year 2060 (to inform the designation of urban and rural reserves).

Depending upon the many factors that will influence our growth, the forecast tells us to expect the seven-county region<sup>1</sup> to have between 2.9 and 3.2 million residents and between 1.3 and 1.7 million jobs by 2030. For the longer term, we should expect between 3.6 and 4.4 million in population and between 1.6 and 2.4 million jobs by 2060.<sup>2</sup>

This recommendation focuses on the middle third of this range as our most likely future. This smaller range will sharpen our options and help the region understand the issues we face.

	Low	Bottom third	Upper third	High
2030 population	1,877,700	1,947,000	1,989,600	2,060,700
2060 population	2,313,900	2,496,500	2,606,300	2,787,800
2030 households	789,700	818,100	835,600	864,700
2060 households	968,500	1,043,300	1,088,300	1,162,700
2030 jobs	1,083,200	1,142,600	1,211,600	1,273,500
2060 jobs	1,345,355	1,473,792	1,608,109	1,754,885

#### Forecast for Metro urban growth boundary

Metro's forecasts begin with the federally-defined seven-county Portland-Beaverton-Vancouver Metropolitan Statistical Area. In order to estimate what share of this growth is expected to locate within the Metro urban growth boundary, a "capture rate" is applied based on historical and forecast growth trends.

<sup>&</sup>lt;sup>1</sup>The Portland-Beaverton-Vancouver Primary Metropolitan Statistical Area (PMSA) consists of Clackamas, Columbia, Multnomah, Washington and Yamhill counties in Oregon as well as Clark and Skamania counties in Washington.

<sup>&</sup>lt;sup>2</sup> Historically, in-migration has accounted for two-thirds of the region's population growth. In the year 2030 in-migration is expected to account for about half of population growth, with births making up the other half.

## Capacity analysis - Where will they go?

Our next step was to determine whether our urban growth boundary has sufficient capacity to accommodate the ranges of population and employment projected in our forecast.

The draft *Urban Growth Report* (UGR) gives us a good idea where our existing policies and level of effort would take us during the next 20 years. The UGR finds that, at least "on paper" (in city and county plans and zoning ordinances), the region has the capacity to accommodate population and job growth within the projected ranges over that period.

However, the UGR also concludes that under current market conditions and the policies and financial structures that we have in place today, the region will not be able to actually realize that potential capacity and accommodate projected growth to the year 2030. We face a gap between the UGB's theoretical capacity and the number of housing units and jobs we can reasonably project will actually be created by the private sector under current conditions.

More importantly, the UGR tells us we are falling short of our targets and aspirations for achieving some of the most fundamental objectives of the 2040 Growth Concept. Development in many of the areas we have targeted for more growth – our designated regional centers, town centers, station communities and main streets within the UGB – is lagging: while there has been some progress, there are not yet enough residents and workers to make these areas the centers of vibrant urban life envisioned in our plans and hoped for by our local partners.

State law says that if we cannot accommodate projected growth within the UGB, we need to add land to the boundary. But this does not solve our capacity problem. Areas added to the UGB since 1998 – Pleasant Valley, Damascus, North Bethany and others – are not urbanizing or attracting new homes and jobs because, among other reasons, we have not found a way to pay for the sewers, water systems, parks, streets and roads needed to make them work as urban places. We also have not yet found the right tools to provide full city governance to these new areas. The region would face the same costs and obstacles on any new land added to the UGB. Moreover, expanding the UGB involves other tradeoffs, including loss of productive farmland, diversion of limited public dollars from our existing communities, longer commutes, and increased carbon pollution.

Lagging development also impedes our efforts to provide transportation options to the region's residents, including efforts to connect centers with high capacity transit; this requires more residents and workers plugging the farebox, and therefore higher densities in a given transportation corridor, to be cost-effective. Failing to provide travel choices leaves more people reliant on the most expensive – and most carbonintensive – mode of surface transportation, the private automobile. Lack of alternatives to auto travel also fills our roads with cars that impede the movement of freight and reduces our economic competitiveness.

In short, our existing policies and levels of investment in our communities will not bring us the outcomes we desire.

# CLOSING THE GAP RECOMMENDATIONS FOR MAKING THE GREATEST PLACE

But there is another message in the *Urban Growth Report*: we can close the gap between the current capacity of the UGB and our forecast growth by investing in our existing communities. That is, we can turn our potential capacity into real capacity by increasing the levels of our investments and taking complementary actions at the policy level. But we must invest at every level – city, county, regional, state, federal and private sector – and we must invest wisely to stimulate private investment.

This recommendation calls for strategic investments and policy actions by all level of government to use land inside the existing urban growth boundary as efficiently as possible to minimize expansion of the urban growth boundary, to make the most of our existing communities and to help make good jobs available to our citizens.

# STRATEGY 1 | MAKE THE MOST OF WHAT WE HAVE Invest to maintain and improve our existing communities

A strategy of investment is the essence of this recommendation. First and foremost, we must find new ways to invest in our future. Specifically:

By December, 2010, the region should adopt an integrated regional investment strategy focused on revitalizing our downtowns, main streets and employment areas consistent with the 2040 Growth Concept.

The region must maintain, replace, and in some cases expand, the public works – water, wastewater and storm water systems, and streets and roads – that are essential to support redevelopment in existing urban areas and new development in areas previously added to the UGB. We must also invest in the community assets essential to making our urban communities better places to live and work: parks, schools, natural areas and trails; town squares and gathering places; and bicycle facilities and sidewalks, for example.

By committing ourselves to maintain and improve these public works and community assets, we will attract complementary investments by the private sector to take advantage of the value added by public investments. By collaborating strategically with private investors and, when appropriate, entering into public-private partnerships, we can further ensure that we will invest the public's dollars in ways that provide the greatest overall benefit to our communities.

Moreover, the region should increase its investments in the reuse and revitalization of old buildings and vacant and underused lots in already developed areas. These investments will bring increased activity and private investment to those areas and support efforts to efficiently accommodate growth within the UGB.

Consideration of the natural environment, impacts on personal and public costs, individual and regional equity, and public health should be factored into all of our investment decisions.

The region should make transportation investments that increase safe, affordable and convenient travel options for everyone, help the region's businesses and traded sector industries remain competitive, and reinforce the region's desired outcomes.

The region has effectively used, and should continue to use, a range of approaches to achieve these outcomes. These approaches include repairing and maintaining our previous investments in transportation facilities and using both market-based and technological means of getting the most out of our existing system. We should also make strategic investments both in transportation facilities that improve freight mobility and in transit, biking and walking facilities to provide residents with more ways to get around.

Perhaps most critically as a stimulus for private investment, we must significantly expand the region's high-capacity transit system to give residents more options than the private auto to travel to work and other daily destinations, to free-up road capacity for movement of freight, to attract and support compact development and to reduce our carbon emissions.

There is not enough money to make all the investments we need. For decades, investments in public facilities have been declining in communities nationwide, and our region is no exception. Despite the current flow of federal "stimulus" dollars, the heyday of nearly limitless federal largesse is over, and state property tax restrictions have further depleted public coffers.

This recommendation, therefore, proposes that we focus public investments in those places around the region where the investments are most likely to help us achieve the outcomes we desire. Moreover, we must link the investments to our desired outcomes, and to one another, to maximize the value of each investment. Finally, we will need to identify the local and regional actions necessary to pursue new sources of funding if we are to maintain and improve our existing communities, accommodate growth efficiently and create favorable conditions for private investment and job creation.

## Focus investments in centers, corridors and employment areas

First, we must concentrate investments within the 2040 Growth Concept's places of highest potential density and established infrastructure. These include centers across the region (areas designated as town centers, regional centers, central city and light rail station communities), important employment areas, and the principal highways and roads ("corridors") that connect centers with frequent bus service. Focusing investment in these places will yield the following benefits, each of which supports outcomes the region seeks to achieve:

**Local aspirations** – The region will invest in the very places cities and counties want to invest local funds to achieve their community aspirations. Regional investments will complement and enhance local investments, and vice versa.

**Existing infrastructure** – This focus will encourage growth in places where sewer, water, storm water facilities, parks and streets already exist, using these services more efficiently and bringing more ratepayers to share their costs.

**Public transit** – The region will be able to accommodate a larger share of forecast growth where we have already made major investments in public transit. Concentrating growth in centers and corridors will give more residents access to transit for commuting and other daily travels, thereby reducing their transportation costs and freeing up road capacity for freight movement. More transit rides means more fares paid and more cost-effective transit.

**Walking and biking** – Higher levels of housing and jobs in centers and corridors will also bring jobs and everyday needs – stores and professional and civic services, for example – within walking and biking distance of many more residents.

**Energy and climate** – Concentrating development in centers and corridors reduces and shortens our trips, thereby reducing energy consumption and the amount of carbon emissions produced by our travels.

**Neighborhood stability** – By absorbing most of the forecast growth in centers and corridors, we can protect our existing residential neighborhoods from the impact of this growth.

**Regional equity** – Because there are centers and corridors in every part of the region, this approach will distribute the benefits of community investments equitably across the region. For example, our Housing Needs Analysis shows a growing number of households in parts of the region spending more than they can afford on housing and transportation during the next 20 years. Investment in new high-capacity transit lines to centers and corridors with disproportionally large numbers of "cost-burdened" households can reduce transportation costs for those households and leave them more money to spend on housing and other essential needs.

#### Link investments

Second, we must link investments in the following ways:

- Link regional investments to local investments and actions to achieve both regional and local aspirations.
- Link investments to achieve multiple outcomes.
- Link investments to make each investment more effective.
- Link public investments to private investments.

The following examples from across the region teach us that linkages make investments greater than the sum of their parts. These successes are stimulating coordinated investments elsewhere.

#### **Current and future successes**

**Portland's** 1988 plan for the River District (north of downtown) called for 1,800 new dwelling units. Pursuant to the plan, the city and the region made a coordinated set of investments: replacement of the Lovejoy ramp from the Broadway Bridge; a streetcar line to downtown; upgrades to public works; a system of new parks connected to one another and eventually to a trail along the river; bike lanes and sidewalks; and other community assets.

As a result of these investments, private investment has increased dramatically, adding 7,600,000 square feet of new building space within three blocks of the streetcar line. By 2008, the district had added 8,000 dwelling units, several hundred of them "affordable" and rendered more so by access to transit, walking and biking facilities. When currently anticipated projects are completed, the district will have added a total of 10,000 dwelling units and 21,000 jobs. Outcomes: the city has built a vibrant, economically prosperous community, rated one of the most walkable in the country.

**Tigard** wants to revitalize its downtown – a designated town center under the 2040 Growth Concept, which calls for higher density housing and employment there. The city has adopted a vision plan that calls for 2,500 new housing units and 900,000 sq. ft. of new commercial floor space. The city has also established an urban renewal district and uses tax increment financing to upgrade public works. In partnership with Metro, Tigard is investing in parks and trails along Fanno Creek, using funds secured through the 2006 natural areas bond measure. As provided in the proposed High Capacity Transit System Plan, Metro will invest regional funds to extend light rail to Tigard's town center when conditions justify the investment. City investments make light rail more feasible financially, and the region's investment in light rail will encourage the new housing and job development the city desires.

**Cornelius** hopes to add jobs to offer more employment opportunities to its residents, who travel long distances to jobs in other cities, and to boost its tax revenues to pay for community assets that would add vitality to its center. The 2040 Growth Concept calls for greater employment and residential capacity along Cornelius' designated main street. The city has asked Metro to designate an area around its main street as a town center to stimulate greater investment. The proposed High Capacity Transit System Plan would provide regional funds to extend light rail from Hillsboro to Forest Grove, passing along Cornelius' main street, when conditions justify the investment. Redesignation of the city's main street as a town center under the 2040 Growth Concept would complement the city's strategy.

Many cities and counties in the region have developed action plans to bring life to their downtowns and other centers. Complementary regional and local investments and actions can shepherd these aspirations to reality. Metro has assembled an inventory of the aspirations of cities and counties for their centers, as well as investments that can help achieve these aspirations (see "Investing in Great Places Matrix" in Section 3 of this recommendation). These collective aspirations, and the investments and policy actions needed to realize them, are ambitious and will require sustained leadership and collaboration to implement.

The region should make use of the full range of existing regional and local investment tools and strategies, including the following:

**Tax increment financing (TIF)** in urban renewal districts has revitalized many lagging urban areas by raising funds to pay for upgrades to public works and community assets that, in turn, attract private investment that generates new tax revenues to pay for the upgrades. Nine cities and Clackamas County use TIF in urban renewal districts.

**Local improvement districts** have helped local governments pay for public works and community assets by assessing fees on properties in the districts that benefit from the services.

**Economic and business improvement districts** have stimulated private investment in industry and businesses in the region's employment areas.

**System development charges (SDCs)** currently cover a portion of the costs of providing a limited list of public facilities to new development: transportation, water supply, sewer, storm water management, and parks. Revisiting local government capital improvement plans in light of the stated aspirations of local communities could result in SDCs that more accurately reflect the full anticipated costs of accommodating growth.

**High-capacity public transit lines** have drawn very significant private investment to the corridors along the lines. The region has endorsed an ambitious program of expanding the region's high capacity transit system to connect regional centers and other centers along principal corridors in the High Capacity Transit System Plan. The plan's "System Expansion Policy" sets targets for cities, counties, Metro and TriMet that signal financial and community readiness for new lines.

**Transit-oriented development investments** by the region have demonstrated that mixed-use, higher density development can succeed in places the private sector has been reluctant to invest. In Gresham, Portland, Milwaukie and other places, transit-oriented development supported by the region's flexible transportation funds is helping to revitalize communities and leading the way for private investment.

**Transportation network improvements** are under-appreciated investments that close gaps in street, bicycle and pedestrian (sidewalks and trail) networks. Adding these missing links increases mobility and accessibility in our centers and corridors throughout the region, while improvements to the network of freight routes are essential to regional prosperity, especially traded-sector industries that rely on the movement of freight. These connections help the region achieve its desired outcomes for transportation choice, vibrant communities, healthy ecosystems, and reducing carbon emissions.

**Natural areas land acquisitions** are preserving thousands of acres of critical habitat and other special places across the region. Investments in protecting natural areas provide refuge and recreation to current and future residents of our urban region, enhancing our sense of place; there is a direct link among these investments and increased property values. These areas also support the healthy function of rivers and streams, filter our water, provide connectivity for wildlife, improve our air quality, and sequester carbon.

**Parks and Nature in Neighborhoods grants** restore and enhance these local and regional assets. These grants support the nature close to home that makes our centers and corridors more livable and connects them to the rest of the region.

Metro and its local government partners should develop an action plan for making the regional and local investments needed to implement Strategy 1, and for linking the investments with the tools described in Strategy 2.

## **New funding**

The region currently lacks the resources to repair and maintain our existing public facilities, let alone build the new sewers, water systems, roads, parks and schools our communities will need to accommodate population and employment growth. The governments of the region must commit to seeking new sources of funding for needed investments in public works and community assets, including local and regional dollars to match federal funds for transportation improvements. This action plan will become the basis for realizing our aspirations and enabling us to protect our urban growth boundary by accommodating growth in our existing communities.

An integrated regional investment strategy would include two major elements:

**Transportation investment** Implement the transportation investment strategy identified in the Regional Transportation Plan (RTP).

The RTP identifies existing revenues as well as aspirational revenue targets to fund a prioritized list of planned transportation projects. Local and regional follow-up actions are required to enact new revenue sources. The region's transportation leaders should create a "road map" identifying the local and regional action steps to generate the levels of revenue envisioned in the RTP.

**Other community investments** Develop a regional action plan to make focused investments in the region's downtowns, main streets and employment areas.

To maintain our existing infrastructure and community assets, and to meet the region's collective aspirations for population and employment growth, regional leaders should develop a strategy for closing the finance gap between our aspirations for development and our current means. This strategy should:

- Refine the investment needs identified in the "Regional Infrastructure Analysis" and "Investing in Great Places Matrix" to begin serving as a "project list" for targeting regional and local resources.
- Identify and recommend local and regional revenue actions to increase the resources available to make the public investments required to implement Strategy 1.

## STRATEGY 2 | PROTECT OUR URBAN GROWTH BOUNDARY

# To the maximum extent possible, ensure that growth is accommodated within the existing UGB.

Residents of this special place understand the relationship between our management of urban growth and the quality of life we enjoy. Metro and its local government partners should employ available policy tools to use land within our existing urban growth boundary more efficiently and avoid adding land to the boundary whenever possible to achieve the outcomes desired by the people of the region. Specifically:

We should manage the urban growth boundary to protect farm and forest land, support a strong economy, and maintain and create great communities.

A complement to the strategy of investment in centers, corridors and employment areas is a policy of maintaining a "tight" urban growth boundary. Expanding the UGB means extension of expensive streets and roads, as well as public water, wastewater and storm water systems, to new areas. Extension of services to new UGB expansion areas diverts limited public dollars from our existing centers and corridors, working against our investment strategy. A tight UGB supports the creation of great communities by sending a signal to the private sector that investments in our downtowns and main streets are investments that will hold their value.

To be clear, this recommendation does not represent a firm resolution against any expansion of the UGB. The *Urban Growth Report* tells us we have a capacity gap; state law tells us we must close the gap. Certainly, we should close as much of the gap as possible by increasing our investments from all levels of government in centers, corridors and employment areas. But if we cannot fully accommodate projected growth through our strategy of investment and the other tools recommended here, we will have to expand the UGB. If we must expand the UGB, we should add land only from our designated urban reserves, and only land that can help us achieve our desired outcomes for our centers, corridors, and employment areas.

The greatest uncertainty facing the region is predicting our industrial capacity needs during the next 20 years. A look back demonstrates how rapidly needs for industrial capacity have changed, how difficult those needs are to predict, and how vulnerable the region is to national and international trends, such as global warming and economic globalization.

In the face of this uncertainty and mindful of our firm desire for a prosperous regional economy, a committee of regional leaders is forming to identify approaches that will allow us to take advantage of real opportunities to attract traded-sector, family-wage jobs in a way that is consistent with the region's overall vision. Options under consideration include:

- Pursuing land assembly and brownfield redevelopment in existing industrial areas;
- Targeting infrastructure investments to make land inside the UGB shovel-ready, and identifying approaches to protect the public's investment;
- Bringing large parcels into the boundary under conditions that severely restrict conversion to nonindustrial use; and
- Designating key parcels as urban reserves and creating a fast-track process to bring them into the boundary when needed.

We must recognize there is a risk associated with maintaining a tight urban growth boundary (little or no expansion). If we hold the UGB and fail to use land inside the boundary more efficiently, some of the households that would otherwise be expected to locate within our region will instead spill over to our neighbors: Vancouver, Sandy, Canby, Newberg, North Plains, Banks, and Scappoose. This spillover could be costly: it may use up more farmland if our neighbors do not use land as efficiently as we do; it may outstrip public services in those cities; and it would likely create many new trips between our neighbor cities and the Portland area, which would require expensive new highway capacity and increase carbon emissions. Just as holding the boundary tight is a complement to the investment strategy, so the investment strategy and the zoning tools and financial incentives discussed below are essential complements to the UGB strategy. These tools will help us use more of the zoned capacity we have inside the UGB to make room for people who would like to live in our communities.

We should use urban and rural reserves to achieve the region's long-term goals.

#### **Urban reserves**

In 2007 Metro and the local governments of the region concluded that the best way to ensure that land we add to the UGB over time produces great communities is to plan ahead for a longer time horizon than the 20-year UGB planning period. A broad coalition of partners from government, business, agriculture and the environmental community worked together to pass legislation allowing the region to establish urban and rural reserves directing where the region will and will not grow during the next 40 to 50 years. Since then, members of that coalition, led by Metro and Clackamas, Multnomah and Washington Counties, have been working to identify the best areas in which to establish these reserves. We are on track to designate them in 2010 as part of our *Making the Greatest Place* initiative.

Designation of urban reserves constitutes a key strategy in achieving the region's desired outcomes. Because land in urban reserves receives the first priority under state law for addition to the UGB, we will be able to select land from urban reserves when needed, with greater certainty that the expansion will survive a legal challenge. This increased predictability sends clearer signals to investors from all sectors, private and public, about where the region will expand. In addition, it means the region will be better prepared to add land to the UGB quickly if the opportunity should arise to recruit a targeted new industry that cannot be accommodated inside the existing UGB.

The four governments who have authority under state law to jointly designate urban and rural reserves (Metro and the three counties) have completed their assessments of the suitability of land outside the UGB for urban reserves and are currently working to prioritize among suitable land to prepare for designation of reserves in 2010. When the time comes to designate urban reserves, it is expected that the partners will use the same caution we would exercise when adding land to the UGB.

#### Forecast for Metro urban growth boundary

	Low	Bottom third	Upper third	High
2060 population	2,313,900	2,496,500	2,606,300	2,787,800
2060 households	968,500	1,043,300	1,088,300	1,162,700
2060 jobs	1,345,355	1,473,792	1,608,109	1,754,885

The following recommendations are made with great respect for the work that has already been done by the many public officials and other parties who have been working for over a year to designate reserves, and with the expectation that many, if not most, of these comments are generally consistent with the direction of that process:

- Acknowledging the uncertainties we face predicting the long-term future, the reserves partner
  governments should designate an amount of urban reserves sufficient to accommodate growth in the
  middle third of the population and employment forecast ranges.
- Our long-term success in focusing growth in our centers and corridors inside the UGB will reduce the amount of urban reserves we need and use over time.
- We ought to anticipate that communities of the future will develop in patterns that use less land and
  emit less carbon than communities of the past. Communities that are ultimately built in reserves added
  to the UGB should provide a more complete array of services near where people live and make it easier
  for people to choose walking, transit and biking for everyday travel.
- The location of designated urban reserves should complement and reinforce our strategy to focus investment in existing centers, corridors and employment areas.
- We should ensure that the designated urban reserves contain land suitable for industrial use adjacent to or near the existing UGB.
- Our designation of urban reserves should minimize loss of our best farmland, our source of food and many other products that make agriculture one of our steadiest and most important industries.
- When designating urban reserves, we should leave space including rural reserves when appropriate between them and our neighbor cities so those cities can retain their identities and achieve their own aspirations.

If the reserves partner governments make the assumptions and apply the recommendations above, the region will be able to accommodate our longer-term residential and employment growth with urban reserves in the range of 15,700 to 29,100 acres. Selecting from the areas described in the Reserve Area Assessments and Recommendations contained in Exhibit 3E-A of this report should enable the designated reserves to fall within that range. These areas include the lands deemed most suitable for future urbanization as great communities by advisory committees in the three counties.

Selection from among lands in these areas will ensure a long-term supply of land for future industries and jobs without undermining the critical farm and forest industries outside the UGB. Selection from these lands will also reinforce our strategies to create great communities inside the UGB.

Finally, Metro and the counties should require that "concept plans" be completed before we add urban reserve land to the UGB. These plans should firmly guide critical decisions about eventual urbanization of this land so it yields the communities that achieve the region's long-term goals. Concept plans should include:

- The location of centers, employment areas, major transportation routes, and public facilities, and how
  these elements will link to communities and roads, sewers, water systems, trails, parks and open spaces
  already inside the UGB.
- Formal agreements among responsible local governments that determine which cities will govern the land and who will provide urban services once it is brought inside the boundary.
- A plan to finance public works (e.g., sewer, water, and roads) and essential services (e.g., schools, parks, sidewalks and trails).

Completing this planning before adding land to the UGB, rather than after, will ensure that future expansion areas can quickly and efficiently develop into great communities that achieve the region's desired outcomes.

#### **Rural reserves**

Rural reserves are the companion to urban reserves. Designation of urban reserves signals where the region will expand the UGB when necessary. Designation of rural reserves identifies areas where the region will not expand.

The reserves partners have been working for many months to identify the agricultural lands, forests and natural landscape features that should not be added to the UGB at any time during the next 40 to 50 years. Rural reserves will provide the same certainty and security to farmers and foresters that urban reserves provide for investors in urban development: working farms and forests can invest in their operations with confidence that the metropolitan region will not add their farms or woodlots to the UGB for decades. This security for the farm and forest industries – the oldest industries in the region and major employers in our urban communities (in processing, for example) – will help the region achieve the economic competitiveness and prosperity that constitutes one of our key desired outcomes. When the time comes to designate rural reserves, the region should exercise the same caution we would use when designating urban reserves:

- The reserves partner governments should designate the region's most important and threatened farmland as rural reserves to help maintain the critical land base needed to support the agricultural industry, from growers to processors to distributors.
- Because of growing concern for a local supply of safe and healthy food, the reserves partner
  governments should keep in mind for designation of rural reserves those areas near the UGB with
  farms that market fresh local food to urban dwellers through the growing network of farmers'
  markets, co-ops, restaurants and grocery stores.
- The reserves partner governments should designate as rural reserves those important natural landscape features that help define our place, are worthy of protection in their own right, and provide "hard edges" to limit long-term urban expansion.
- The reserves partner governments should use rural reserves to protect our sense of place by ensuring some rural separation remains between our metropolitan region and our neighboring cities.
- The same uncertainties that should cause us to limit the amount of urban reserves we designate should also cause us to leave some land near the urban reserves undesignated as rural reserves.

Designation of rural reserves is evidence of a strong regional commitment to protect these lands from urbanization over the long term. The four partner governments should make good on this commitment to working farm and forest families by pursuing additional actions to keep the farms and woodlots in the reserves available for food and fiber production. For example, voluntary "transferable development credits" programs would reduce the number of new non-resource dwellings in these areas by paying farm and forest landowners for their development rights and selling the rights to developers in centers and corridors within the urban growth boundary.

We should prepare for and support private investment in efficient development through greater use of existing zoning strategies, financial incentives, and other tools.

#### **Zoning tools**

The "seeds" of investment will grow best if they germinate on fertile ground. There is much fertile ground in the region as the result of thoughtful planning and zoning by cities and counties to put the 2040 Growth Concept into place. But not all centers, corridors and employment areas are ready for investment. To help make these places ready, the region should work in partnership with cities and counties to link regional investments with local "readiness" actions, including the following:

- Change zoning regulations in centers and corridors to allow use of substandard lots, a broader mix of uses, less parking and higher densities.
- Re-examine current zoning limitations on those corridors identified for future high capacity transit
  investments in the High Capacity Transit System Plan and make changes to achieve levels of housing
  and employment capacity needed to support and justify the projects.
- Change zoning regulations in industrial areas to protect these prosperity assets from encroachment by non-industrial uses.

Local governments are already making changes to their zoning codes to achieve higher levels of urban activity in their centers and corridors and to put more of residents' daily needs within walking distance of their homes. These actions will bring more residents and workers to regional and town centers to share the costs of operating and maintaining services and community assets, such as transit and parks. More residents and workers will also support the restaurants, bakeries, coffee shops and other businesses that make our centers lively and prosperous. This recommendation urges cities and counties to take the additional actions that will stimulate the private sector to invest in ways that realize the potential capacity of our centers to accommodate future job and population growth.

#### **Financial tools**

Financial incentives encourage private investment in downtowns, main streets and employment areas. Cities across the region use these tools to stimulate housing and employment in key locations, but they are not being used to their fullest potential. Accordingly, local governments across the region should increase the use of these existing tools to prepare for and support investment in efficient development. Examples show the variety of incentive programs available to local governments:

- Gresham and Milwaukie have used the state's Vertical Housing Tax Credit in their downtowns to incentivize private investment in high-density, mixed-use projects by reducing developers' up-front costs through temporary tax relief. Wood Village is applying to the state to establish such a program.
- Portland and Gresham have employed the multiple unit housing tax exemption to encourage private investment in transit-supportive, multi-family housing in their light rail station communities.
- Clackamas County, Beaverton, Sherwood, Milwaukie and Portland are a few of the local jurisdictions who have taken advantage of the U.S. Environmental Protection Agency's Brownfields Assessment and Cleanup funds to clean up "orphan" sites and get them back on the market for private employment and housing projects. Metro uses brownfields funds to assess potential contamination at sites across the region and provide information and other resources to assist local cleanup of the sites.
- System development charges (SDCs) are a principal source of funding for water, sewer and storm water systems, streets and roads, and parks. Oregon City and Gresham have adopted Impact-Based SDCs that vary the charges to more equitably reflect the lower costs associated with development in their downtowns as compared to less urbanized areas and to provide an incentive to develop there.
- Property Tax Abatement programs can entice industries to targeted employment areas. Forest Grove uses tax abatement (three and five-year exemptions) to attract new industries to its Enterprise Zone.
- Main Street programs make funds available for "sprucing up" main streets adding street trees and benches, pedestrian improvements and new building facades, for example – to attract people and businesses.
- Excise Tax Planning Grants, new in 2009, will help local governments develop action plans for revitalization of their centers.

These financial incentives can stimulate the private market to use land in centers, corridors and employment areas more efficiently, particularly if the incentives are used in concert with investments and other tools. Today, these programs are underutilized. Cities and counties across the region should make more aggressive use of these tools to achieve their aspirations for their centers, corridors, and employment areas while helping the region to close its "capacity gap" and to protect farm and forest land from development.

#### **Efficiency tools**

There are many other actions Metro and other local governments can take to encourage efficient use of land and transportation systems. The region should make widespread use of the following tools and strategies:

**Land assembly**, used by Hillsboro in its remarkably successful strategy to attract high-tech development (a former large proposed residential development today is the site of Intel's Ronler Acres facilities), can provide larger properties that are more attractive to the industries that need large sites.

**Transportation system and demand management** conserves the capacity of our existing transportation system and yields benefits analogous to energy conservation: by getting more performance out of the same investments, it is often less expensive than creating new capacity by, for example, building a new freeway interchange.

- Gresham installed an "adaptive traffic signal timing system" that reduced travel time by ten percent and saved 74,000 gallons of fuel in a year.
- Portland used an "individualized marketing program" to inform residents along the new MAX Yellow Line about alternatives to drive-alone trips. Auto trips have declined nine percent and transit ridership has increased 24 percent among residents who participated in the program.

Programs such as these increase system efficiency, reduce demand, conserve energy, and reduce carbon emissions. This recommendation proposes a comprehensive program of system and demand management – from incident response to congestion pricing – in the Transportation System Management and Operations Action Plan, part of the Regional Transportation Plan.

**Parking management** has proven successful in reducing congestion in portions of centers with dense concentrations of retail, professional and civic services. Communities should employ a range of parking management techniques – shared parking, lower minimum and maximum parking standards, structured parking and metered parking – in the Regional Transportation Functional Plan and the investment strategy.

**Service agreements** can reduce the time and cost of providing urban services to developing areas. For example, the cities of Happy Valley and Damascus signed an agreement to determine which city would annex unincorporated territory between them to avoid time-consuming and expensive case-by-case disputes. To achieve similar benefits, areas designated urban reserves should be covered by service agreements as a pre-requisite to their addition to the UGB. This recommendation also proposes amendments to Metro's boundary change code to ensure that new cities are capable of providing a level of urban services that enables them to be great communities.

These tools, particularly if integrated into an overall strategy of investments and incentives, can facilitate, encourage and support development in centers, corridors and employment areas that will help the region achieve multiple desired outcomes.

#### **STRATEGY 3: WALK OUR TALK**

#### Be accountable for our actions and responsible with the public's money

Both our experience and extensive modeling give us confidence that investing in the downtowns and main streets of our existing communities, maintaining a relatively tight UGB, and using the various policy and financial tools described above will help us achieve the outcomes we desire and close the capacity gap identified in the *Urban Growth Report*. But empirical evidence will be needed to tell us whether the strategies are succeeding and to inform future decisions as the region moves forward.

For that reason, it is critical that we establish a system to measure our progress toward achieving our desired outcomes and respond to the results.

Accordingly, the region should:

**Develop and adopt** a set of performance targets specifically based on the region's desired outcomes. For example, one of the region's desired outcomes is leadership in minimizing contributions to global warming. A performance indicator associated with this outcome is reduction of carbon emissions. The logical target might be the reduction levels adopted by the Oregon Legislature in 2007.

**Measure** performance on a periodic basis and report the results to the region. Evaluation against the performance indicators agreed to by regional partners could be conducted by an objective third party.

**Adapt** our policies and investment strategies based on what we learn.

**Be accountable** to each other and the people of the region for achieving the outcomes we have agreed to pursue.

**Ensure** that public investments are consistent with the publics values and priorities.

#### **PUTTING THE STRATEGIES IN PLACE**

DECISION	WHEN	WHO
<ul> <li>Regional Transportation Plan – accepts policies, projects and funding strategy as the long-range blueprint for the region's transportation system</li> <li>Revise the 2004 Regional Transportation Plan (RTP)</li> <li>Adopt new and revised components: the Transportation System Management and Operations Plan, the Regional Freight Plan, and the High Capacity Transit System Plan</li> <li>Adopt new transportation policies</li> <li>Adopt a list of transportation projects the region expects to undertake during the planning period</li> <li>Revise the Regional Transportation Functional Plan to prescribe how cities and counties help implement the new RTP</li> </ul>	December 2009	Joint Policy Advisory Committee on Transportation and Metro Policy Advisory Committee make recommendations to Metro Council; Metro Council votes
<b>Urban Growth Report</b> – estimated capacity of the metro region to accommodate population and job growth over the next 20 years	December 2009	Metro Policy Advisory Committee makes recommendation to Metro Council; Metro Council votes
<b>20-year capacity ordinance</b> – describes how the region will accommodate the next 20 years of population and employment growth	December 2010	Metro Policy Advisory Committee makes recommendations to Metro Council; Metro Council decision
<b>Urban reserves</b> – land outside the urban growth boundary identified for potential future urban development	December 2009	Metro Council and three counties identify potential urban reserves through intergovernmental agreements
<b>Rural reserves</b> – land outside the urban growth boundary identified for continued use as farmland or natural area	December 2009	Clackamas, Multnomah and Washington counties identify potential rural reserves through intergovernmental agreements with Metro
Urban reserves designated	Spring 2010	Metro Council designates urban reserves by amending framework and functional plans
Rural reserves designated	Spring 2010	Clackamas, Multnomah and Washington counties designate rural reserves by amending comprehensive land use plans
<b>Regional Transportation Plan</b> – final adoption, which initiates local plan updates	Summer 2010	Joint Policy Advisory Committee on Transportation and Metro Policy Advisory Committee make recommendations to Metro Council; Metro Council votes

#### **NEXT STEPS**

This recommendation kicks off the decision-making phase of *Making the Greatest Place*. It is intended to stimulate public discussion of possible courses of action to improve our communities.

Concerted action by Metro and the other local governments of the region can put us on track to build great communities, limit expansion of the UGB, support a strong economy, and achieve important outcomes on behalf of the people of the region. Action by cities and counties to encourage higher levels of development in their centers, corridors and employment areas can help local communities to achieve their own aspirations to become more livable, lively and prosperous, and can also help the region to accommodate growth efficiently.

#### This recommendation, then, is a call to action. Action comes next.

For Metro's part, the Council will "accept" the 2005-2060 Regional Population and Employment Forecast, the Urban Growth Report and performance indicators to evaluate possible courses of action by resolution in December of this year. Immediately thereafter, Metro will work with its partner local governments and many others to improve each of the draft elements of the three ordinances. Then the Council will take its actions to adopt the ordinances in 2010.

To download the complete report, find out about open houses and public hearings, or to provide comments, visit **www.oregonmetro.gov/greatestplace** 



Clean air and clean water do not stop at city limits or county lines. Neither does the need for jobs, a thriving economy and good transportation choices for people and businesses in our region. Voters have asked Metro to help with the challenges that cross those lines and affect the 25 cities and three counties in the Portland metropolitan area.

A regional approach simply makes sense when it comes to protecting open space, caring for parks, planning for the best use of land, managing garbage disposal and increasing recycling. Metro oversees world-class facilities such as the Oregon Zoo, which contributes to conservation and education, and the Oregon Convention Center, which benefits the region's economy.

#### Metro representatives

Metro Council President – David Bragdon Metro Councilors Rod Park, District 1 Carlotta Collette, District 2 Carl Hosticka, District 3 Kathryn Harrington, District 4 Rex Burkholder, District 5 Robert Liberty, District 6

Auditor – Suzanne Flynn

#### www.oregon**metro.gov**

#### Metro

600 NE Grand Ave. Portland, OR 97232-2736

503-797-1700

#### Help make our region the greatest place

Public comment period, noon Sept. 15 to 5 p.m. Oct. 15, 2009

Metro Council seeks public comment on an integrated set of recommendations to sustain economic competitiveness, protect farms and natural areas, and enhance the quality of life in our communities. Read the Metro Chief Operating Officer's recommendation at **www.oregonmetro.gov/greatestplace** and tell us what you think.

#### Transportation priorities for the next 25 years

Comment opportunity on policies, projects and funding strategies within the long-range blueprint for our transportation system, the 2035 Regional Transportation Plan. Approval of the final, complete 2035 RTP expected in June 2010.

#### Criteria for selecting urban and rural reserves outside the Urban Growth Boundary

Early chance to weigh in on general criteria for selecting reserves for the next 50 years. Formal comment period expected to start in late October and the final decision in 2010.

#### Regional employment and population forecast for the next 20 and 50 years

Final comment opportunity on the Urban Growth Report which contains population and employment forecasts that affect urban growth boundary decisions made in the next two years.

.....

#### Open houses and public hearings

#### Monday, Sept. 21

Hillsboro Civic Center, room 113 A and B Open house 2 to 4 p.m. *Spanish interpreter* 

#### Tuesday, Sept. 22

Multnomah County Library, North Portland branch Open house 5 to 7:45 p.m. Spanish interpreter

#### Thursday, Sept. 24

Beaverton City Hall Open house 4 p.m.; hearing 5:15 p.m.

#### Thursday, Oct. 1

Gresham Conference Center, Oregon Trail room Open house 4 p.m.; hearing 5:15 p.m.

#### Thursday, Oct. 8

Happy Valley City Hall Open house 4 p.m.; hearing 5:15 p.m.

#### Tuesday, Oct. 13

Clackamas County Public Service Bldg. Open house 4 p.m.; hearing 5:15 p.m.

#### Thursday, Oct. 15

Metro Regional Center, council chamber Open house 4 p.m.; hearing 5:15 p.m.

Oral testimony limited to two minutes. Come prepared to submit your remarks in writing.

#### Other ways to comment

E-mail: greatestplace@oregonmetro.gov

Mail: Greatest Place Comments, Planning and Development, 600 NE Grand Ave., Portland. OR 97232

Web: www.oregonmetro.gov/greatestplace

Call: 503-797-1735

All Metro meetings are wheelchair accessible. Listening devices for people with a hearing impairment are available in the council chamber upon request. Interpreters for people with limited English or a hearing impairment are available with 48 hours advance notice. Call 503-797-1551 or TDD 503-797-1804 to request these services. For transit service and schedules, go to www.trimet.org.



### Making the Greatest Place Fall 2009 Advisory Committee Schedule Draft 9/29/09 subject to change

	Week of	Week of	Week of	Week of	Week of	Week of	Week of	Week of	Week of	Week of	Week of	Week of	Week of
	September 14	September 21	September 28	October 5	October 12	October 19	October 26	November 2	November 9	November 16	November 30	December 7	December 14
MTAC	Briefing on COO recommendation			MPAC adoption process; Discuss UGR, forecast		Recommendation to MPAC on performance measures, discuss RTP; UGR if needed		Recommendation to MPAC on UGR and RTP		Comments to MPAC on reserves	TBD		
MPAC		Briefing on COO recommendation; UGR, RTP, Reserves including risks of designating too much or too little urban reserves			Discuss UGR, forecast and performance measures	UGR and performance	Recommendation to Council on Performance measures; Deadline for proposed amendments on RTP and UGR			Recommendation to Metro Council on UGR and RTP; discuss Reserves IGAs; deadline for proposed amendments on Reserves		Recommendation to Metro Council on Reserves IGAs	
TPAC		Briefing on COO recommendation; Discuss RTP issues					RTP public comments; recommend performance measures			Recommendation to JPACT on RTP Resolution			
IPACT		(invited to attend MPAC briefing)		Briefing on COO recommendation; Discuss RTP policy issues				Deadline for proposed JPACT amendments to RTP	Discuss RTP issues and consider public comments			Recommendation to Metro Council on RTP resolution	
Council	Briefing on COO recommendation					Work Session	session with Core 4	Deadline for proposed Council amendments to RTP		Work Session	Action on Performance measure resolution Dec. 1: Deadline for Council amendments on UGR & Reserves	Action on UGR and forecast resolution; action on reserve IGAs	Action on RTP resolution
Open houses & hearings		Open Houses: Sept. 21 -Hillsboro; Sept. 22 N. Portland Open house/hearing: Sept. 24 Beaverton		Open House/ Hearing Oct. 8 - Happy Valley									
<b>Other</b> (briefings & stakeholders)	Tigard City Council, OAN, Bi-State, CREEC, Mult. Co. Farm Bureau	N. Clack & Hillsboro Cham, LO CC, Clack. Co. EDC, CCA, S Metro Biz Alli RSC, C4, legislators		WCCC, EMCTC, NAIOP, Mult. Co. BCC, Boring CPO, Gresham Chamber, EMEA		1000 Friends, Wash. Co. BCC, Wash. Co. Farm Bureau	WEA board, TriMet board						

Color Key:

Regional Transportation Plan (RTP) issues = Blue
Urban Growth Boundary (UGB)/Forecast issues = Green
Urban and Rural Reserve (Reserves) issues = Red

Performance measures = brown

600 NE Grand Ave. Portland, OR 97232-2736 503-797-1700 503-797-1804 TDD 503-797-1797 fax



Date: September 30, 2009

To: JPACT members, alternates and interested parties

From: Kim Ellis, Principal Transportation Planner

Re: Process and Timeline for Addressing RTP Public Comments and Unresolved Issues

#### **Purpose**

The region is nearly finished with a major update to the Regional Transportation Plan (RTP). This memo summarizes the process for addressing public comments and unresolved issues identified in the draft plan prior to JPACT action on December 10, 2009.

#### **Background**

The 30-day public comment period ends on October 15, 2009. Chapter 5 of the draft RTP describes unresolved issues and the remaining work needed to finalize the plan (*see Section 5.7, pages 20-27 of the draft RTP*). **Table 1** identifies the process for addressing the unresolved issues – and highlights three issues for JPACT discussion in October and November. In October, the Transportation Policy Alternatives Committee (TPAC) will develop recommendations for addressing public comments and other unresolved issues. The recommendations will be brought forward to JPACT in November. Additional JPACT discussion items may be identified at that time.

Table 1. Process for Addressing Unresolved RTP Issues identified in Chapter 5 of draft RTP

		Unresolved issue	Timeline for completion	RTP Work Group	TPAC	MTAC
on Oct. 7.	1.	Corridor refinement plan priorities	Sept. – Nov. '09	Oct. 12 and 26	Sept. 25 and Oct. 30	Oct. 21
JPACT discussio ems for C and Nov	2.	Sunrise Project EIS recommendations	Sept. – Nov. '09	n/a	Sept. 25	n/a
JP disc items and	3.	RTP performance targets	Oct. – Nov. '09	Oct. 12 and 26	Oct. 30	Oct. 21
T	4.	System analysis <sup>1</sup>	Oct. – Nov. '09	Oct. 12	Oct. 30	n/a
and MTAC items <u>not</u> ed for JPAC cussion	5.	Rural arterial definition review and map update	Oct. '09	n/a	Oct. 30	Oct. 21
TPAC and MT work items <u>n</u> scheduled for JI discussion	6.	I-84/US 26 connector system map designation	Sept. – Nov. '09	n/a	Oct. 30	n/a
TF w sche	7.	I-5/99W connector study recommendations	Sept. – Nov. '09	n/a	TBD	n/a

<sup>&</sup>lt;sup>1</sup> Final system analysis and conformity determination to be completed in the Dec. '09. – Mar. '10 timeframe.

		Unresolved issue	Timeline for completion	RTP Work Group	TPAC	MTAC
s to be tance"	8.	Alternative mobility standards for state facilities in the Metro region	Sept. '09 – Feb. '10	TBD	Oct. 30 (process update)	Oct. 21 (process update)
ork items P "accep n	9.	Rural arterial policy updates to respond to urban and rural reserve designations	Post UR/RR design addressed in next R		n Spring 2010;	to be
MTAC wor post-RTP action	10.	Mobility corridor strategy documentation	Oct. '09 – Feb. '10	Oct. 12 (template)	Jan./Feb. '10	n/a
TPAC and MTAC work items to be addressed post-RTP "acceptance" action	11.	High Capacity Transit system expansion policy implementation	Oct. – Nov. '09	Oct. 12	n/a	n/a
TPA addr	12.	Local implementation and functional plan amendments	Dec. '09 – Mar. '10	TBD	TBD	TBD

#### **Next steps**

A log of public comments and recommendations for amendments to the draft RTP will be presented to JPACT at the November meeting. The comment log will be grouped according to "discussion" and "consent" items. The comment log will include proposed amendments identified by the Metro Technical Advisory Committee (MTAC) and TPAC as well as other amendments recommended to respond to public comments received between September 15 and October 15, 2009.

October 15	RTP comment period ends
October 21	RTP comment log prepared and organized by "discussion" and "consent" items
October 28	Deadline for MPAC member amendments to RTP
November 2	Deadline for JPACT member amendments to RTP
November 4	MTAC recommendation to MPAC
November 12	JPACT discussion on RTP performance targets, corridor refinement plan priorities and any other "discussion" items called out in the RTP comment log
November 18	
Troveniber 10	MPAC recommendation to the Metro Council
November 20	MPAC recommendation to the Metro Council  TPAC recommendation to JPACT
November 20	TPAC recommendation to JPACT

Following "acceptance" by the Metro Council, staff would then complete a final analysis of the plan's projects and prepare findings, a final draft document, alternative mobility standards and regional transportation functional plan amendments for public review and hearings in Spring 2010.

MPAC, JPACT and the Metro Council will consider final adoption of the RTP by ordinance in June 2010.



Date: September 30, 2009

To: JPACT members, alternates and interested partiesFrom: Deborah Redman, Principal Transportation PlannerSubject: Draft Corridor Refinement Plan Prioritization Factors

#### **PURPOSE**

The public review draft 2035 Regional Transportation Plan (RTP) identifies five mobility corridors where more analysis is needed through a future corridor refinement plan (CRP). Refinement plans generally involve a combination of transportation and land use analysis, multiple local jurisdictions and facilities operated by multiple transportation providers. Metro or ODOT will initiate and lead necessary refinement planning in coordination with other affected local, regional and state agencies.

In order to move forward, agreement is needed on screening factors that can be used to compare and prioritize the relative urgency of planning for future transportation solutions across the region's mobility corridors. The purpose of this discussion is to review and refine the draft CRP prioritization factors. The factors will be used to prioritize the proposed CRPs, by the end of 2009.

The holistic (multimodal and land use) planning evaluation that will be accomplished through the CRP(s) that are ultimately conducted will examine performance, costs and benefits of identified land use and transportation solutions that will in turn help refine, package and prioritize locally supported projects and other strategies to address corridor issues.

#### ACTION REQUESTED

JPACT direction on refinements to the proposed prioritization factors. JPACT's direction will be forwarded to the RTP Work Group on October 12<sup>th</sup> and 26<sup>th</sup> to be used in the prioritization process. TPAC and MTAC will develop a staff recommendation in October. TPAC's recommendation will be brought to JPACT for discussion in November and action in December. (A full schedule is found at the end of this memorandum.)

#### MOBILITY CORRIDORS RECOMMENDED FOR FUTURE CORRIDOR REFINEMENT PLANS

The 2035 RTP introduced the concept of regional mobility corridors, expanding the region's focus on mobility from individual facilities to the network of facilities and the adjacent land uses they serve. The concept focuses on the region's network of freeways and highways and including parallel networks of arterial streets, regional bicycle parkways, high capacity transit, and frequent bus service. The function of this network of integrated transportation corridors is metropolitan mobility – moving people and goods between different parts of the region and, in some corridors, connecting the region with the rest of the state and beyond.

As stated in Chapter 5 (p. 8) of the public review draft of the 2035 Regional Transportation Plan:

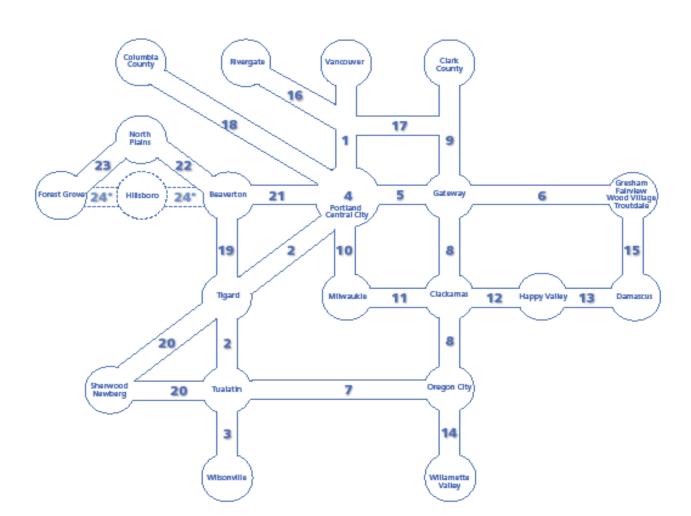
The main objective of the RTP mobility corridor work program was to gather information to help define the need, mode, function, and general location of facilities within each mobility corridor

consistent with the TPR. The needs assessment was developed based on RTP policies and used to guide the identification of projects and programs during RTP system development phase. Under the mobility corridor concept framework, when this determination cannot be made, the mobility corridor needs a refinement plan. Corridor refinement plans are intended to be multimodal evaluations of possible transportation solutions, including land use solutions. Using the results of the mobility corridor work program, the RTP has identified a list of mobility corridors that do not meet the outcomes performance standards of the RTP and do not fully answer questions of mode, function and general location. These corridors need refinement planning and are listed below:

#### **Mobility Corridors Recommended for Future Corridor Refinement Plans**

- Mobility Corridors #2, #3 and #20 Portland Central City to Wilsonville, which includes I-5
   South
- Mobility Corridor #4 Portland Central City Loop, which includes I-5/I-405 Loop
- Mobility Corridors #7, #8 & #9 Clark County to I-5 via Gateway, Oregon City and Tualatin, which includes I-205
- Mobility Corridor #15 Gresham/Fairview/Wood Village/Troutdale to Damascus
- Mobility Corridor #24 Beaverton to Forest Grove, which includes Tualatin Valley Highway

#### **Mobility Corridors in the Portland Metropolitan Region**



#### DRAFT PROPOSED CRP PRIORITIZATION FACTORS

In past CRP prioritization processes, Metro staff and its technical advisory committee developed five major criteria to assess and compare the corridors:

- Support of key 2040 land uses
- Congestion
- Support of 2040 transit plans

- Support of 2040 freight goals
- Safety and reliability

Although 2040 land use consistency was included as an evaluation criterion, the previous process focused more or less on a technical evaluation of highway corridors that needed additional planning work.

As regional policy directives have evolved, so must the CRP prioritization process. The following screening-level prioritization factors reflect an emerging transactional approach to planning and implementing projects within the Metro region, wherein regional actions and local actions are coordinated and leverage one another. This approach to CRP selection adapts elements of the successful High Capacity Transit (HCT) System Plan evaluation criteria for use in this broader, multimodal context. It also folds in the work of mobility corridor strategy development, and includes the previous corridor refinement plan ranking as a measure under the second factor, Consistency with State and Regional Plans and Policies.

This draft incorporates direction from the RTP Working Group (September 21) and TPAC (September 25) as well as additional staff review. As in the past, the factors will be applied at a sketch-planning level of detail, using available data or, if possible, outputs from the RTP modeling now underway. Scoring of each factor, whether technical or non-technical in nature, will be "high, medium, low" consistent with previous rating methodology. Also consistent is the use of factors and measures that include both "need" and "ripeness" measures that can apply both to technical and political factors.

Note that when a potential CRP study area includes an HCT element, the transit portion of that screening will default to the approved HCT System Expansion Plan Framework. (Other transit options such as local service, elderly and disabled service, etc. will be examined as part of any CRP.)

#### **How Prioritization Factors Support the Six Regional Desired Outcomes**

It is important that selection of the CRP(s) be in alignment with the six regional desired outcomes that were adopted by MPAC and the Metro Council as part of the "Making the Greatest Place" initiative. The bullets listed below show the key supporting indicators within the five factor categories relate to desired outcomes. Note that several factors support more than one outcome, or loosely relate to all of them.

- Vibrant Communities (A3, C1)
- Economic Prosperity (A4, B3, E1, E3)
- Safe and Reliable Transportation (C1, E2)
- Leadership on Climate Change (A3, C1, C2, E1)
- Clean Air and Water (A2, A3)
- Equity (B1, B2, C1, D1, E3)

#### A: Consistency with State and Regional Plans and Policies

A1: Previous CRP ratings/ranking

A2: Support Region 2040 (primary and secondary land uses)

A3: HCT ranking

A4: Freight Plan consistency

#### **B:** Local Commitment and Support

B1: Demonstrated local jurisdiction support

B2: Demonstrated community interest in issues under consideration

B3: Compatible with locally adopted land use & transportation plans (need for land use certainty)

B4: Commitment to pursue funds for CRP from ODOT, TriMet and/or local jurisdictions

**C: Environment** (Note that the measures identified for this category of factors recognizes that transportation is a lever, and stands as a proxy, for several important environmental outcomes, including reductions in pollutants and greenhouse gas.)

C1: Lack of travel choices (measure of need for "completeness") (2005 sidewalk, transit and intersection measures from Mobility Atlas)

C2: Traffic volumes on corridor roadways

#### D: Equity

D1: Corridor volumes of low-income, senior and disabled, and minority and/or Hispanic communities

#### E: Economy

E1: Congestion (volume to capacity ratios for regional throughways and arterial streets

E2: Safety (number of Safety Priority Index System (SPIS) locations)

E3: Return on corridor investment (households and jobs served)

#### Proposed Steps to Complete CRP Prioritization Process in 2009

Metro proposes the following timeline and process to prioritize completion of the CRPs by the end of this year, and ensure agency consensus within the region:

- 1. Metro staff develops a matrix for the five potential CRP corridors, with the above factors and measures to be scored "low, medium, high" for each corridor.
- 2. October 5, 2009: Metro staff convenes regional partners (ODOT, TriMet, City of Portland and county staff) to complete the scoring and ranking matrix. Others are welcome to attend and participate in this exercise, but all will have several chances to review and comment, as identified in this schedule.
- 3. October 8, 2009: JPACT review and comment of draft factors (input to October 12 RTP Work Group)
- 4. October 12, 2009: RTP Work Group will review and comment on results of technical prioritization process.

- 5. October 21, 2009: MTAC review and comment
- 6. October 23, 2009: MPAC review and comment (provide input to JPACT)
- 7. October 26, 2009: RTP Work Group will review staff recommendations, with revisions that may have been required.
- 8. October 30, 2009: TPAC review and comment
- 9. November 4, 2009: MTAC recommendations to MPAC as part of RTP resolution
- 10. November 12, 2009: JPACT review and comment
- 11. November 18, 2009: MPAC recommendation to Metro Council as part of RTP resolution
- 12. November 20, 2009: TPAC recommendation to JPACT as part of RTP resolution
- 13. December 10, 2009: JPACT recommendation to Metro Council as part of RTP resolution
- 14. December 17, 2009: Metro Council considers action on RTP resolution



#### Department of Transportation

Region 1 123 NW Flanders Portland, OR 97209-4019 (503) 731-8200

FAX: (503) 731-8259

DATE: September 29, 2009

TO: Oregon Transportation Commission

File Code:

FROM:

Jason Tell, Manager, ODOT Region 1

Robin McArthur, AICP, Planning and Development Director, Metro

**SUBJECT:** Metro Request for alternative mobility standards

The Portland region is nearly finished with a major update to the Regional Transportation Plan (RTP). The updated RTP includes significant new policy and fiscal initiatives that will help the Portland region cope with rapid growth in the face of limited transportation funding. The plan sets forth a new, corridor-based strategy for protecting mobility on ODOT facilities that continues to support the Oregon Transportation Plan and Oregon Highway Plan, while also meeting regional objectives for managing growth and maintaining livability.

This new multimodal and multi-facility mobility corridor approach calls for tailored mobility standards that help achieve corridor-specific outcomes for economic development and community health, while protecting through-movements of statewide and interstate travel. The purpose of this memo is to inform the Commission of the collaborative work Metro and ODOT staff will undertake to develop a more comprehensive and tailored set of mobility standards in the Portland metropolitan area. This work will involve drafting alternative Oregon Highway Plan standards for OTC consideration in early 2010, leading to final adoption of the RTP in late spring. Metro and ODOT anticipate coming to the Commission in Winter 2010 with a presentation on the extent of the congestion problem and the proposed approach to resolving it, and again in the Spring of 2010 with proposed alternative mobility standards and a broad range of actions to maintain highway performance as much as feasible and avoid further degradation.

ODOT and Metro staff have outlined the following principles for drafting alternative mobility standards:

- The RTP Mobility Corridors will serve as the alternative mobility policy framework.
- Volume to capacity (V/C) will continue to be the primary measure of mobility for interstate highways and OHP freight routes.
- 3. Interim V/C standards may be developed for RTP "refinement plan corridors", where more analysis is needed to determine the modes, functions, mobility standards and other performance standards, and general locations of improvements. These are corridors where more planning is required to identify feasible transportation solutions -- five refinement plans are proposed in the draft RTP.
- 4. Mobility standards will be tailored for each mobility corridor.

- 5. The V/C standards may be organized by peak hours and/or days, or by the duration of congestion within a given period.
- 6. Policy about the function of individual interchanges within the Metro region could be established.
- 7. The ability of ODOT to require traffic and safety mitigation through the development review and plan amendment process will be retained.
- 8. District and Regional Highways could be managed using multiple or graduated standards that help the region meet desired growth management goals along these routes.

As part of the remaining steps in completing the RTP update, the region will document the inability to meet the current mobility standards due to severe financial, environmental and land use constraints, together with the need to accommodate additional growth, leading to the need for alternative OHP mobility standards. Metro and ODOT are working in coordination with local partners on all aspects of the new plan, including the development of mobility corridor strategies and alternative mobility standards.

As part of the findings of consistency with Actions 1F.3 and 1F.5 of the OHP, Metro and ODOT will develop a table of responses that includes a description of the region's and local jurisdictions' proposed actions to maintain performance of state highways as much as feasible, in the RTP as well as local TSPs, land use plans, and development approvals, with identification of responsibilities and a timeline for completion of this work.



#### **Department of Transportation**

Transportation Building 355 Capitol Street NE Salem, Oregon 97301

August 28, 2009

File Code:

Re:

**Local Agency ARRA Projects** 

Obligation of Federal Funds & Contingency Plans

Now that project selection and funding allocation have been completed, the next major milestone in the delivery of the ARRA funded projects will be the obligation of federal funds.

It is imperative that all Federal ARRA funds allocated to Oregon be obligated by March 1, 2010 so that Oregon qualifies for additional possible ARRA funding. To ensure that all the ARRA funds allocated to local agencies are obligated, each local agency must have a contingency plan in place to address the issue of spending all of their available ARRA funds. This is important because recent bids for construction projects have been coming in below the engineer's estimate.

Please work with your Local Agency Liaison to develop this needed contingency plan. If you do not have a contingency plan and your project bid comes in low, your unused ARRA funds may be withdrawn for use on other projects. The Oregon Local Program Committee will determine how unused ARRA funds will be applied.

Contingency plans could be a simple form with a check list or a prioritized list of options, such as:

#### We intend to:

- Develop our project so that it exceeds available ARRA funding and cover the project cost, over available ARRA funding, with local funds. In the event the project comes in lower than expected, we plan to reduce the local funding amount before contract award.
- Add an additional project which can meet the December 31, 2009 PS&E milestone. The project can be for the PE and/or R/W phases only with construction planned in the future using non-ARRA funds.
- 3. Negotiate an exchange of ARRA funds with another agency for non-ARRA funds.

**Important:** The use of Contract Change Orders (CCO) for the sole purpose of spending additional ARRA funding is no longer allowed by FHWA. CCO must be limited to those items of work that are critical to complete a project. Please coordinate with your Local Agency Liaison for guidance regarding the use of CCO. This coordination is vital because ODOT is responsible to approve all CCO for federally funded local agency projects.

The Local Government Section, at the request of the Oregon Local Program Committee, shall use the following process/timeline for the reallocation of uncommitted or unspent local agency ARRA funds:

- September Analyze existing projects and by September 15, 2009 send warning letters to local agencies whose projects will not meet the PS&E deadline of December 31, 2009. Local agencies will be given two weeks to identify a cure and get their project back on schedule to meet the PS&E milestone. Local agencies must submit a revised schedule to the ODOT Local Agency Liaison or Local Government Section by October 1, 2009. Additional projects to spend ARRA funds may be proposed by the local agency. These projects must meet the December 31, 2009 PS&E milestone.
- October Analyze projects and send appropriate warning letters to local agencies as needed.
- November ODOT will send letters to local agencies rescinding allocation of ARRA funds for projects which can not meet the December 31, 2009 PS&E milestone. Funds will be reallocated as noted below.
- December PS&E Milestone, December 31, 2009.

The Local Government Section, as requested by the Oregon Local Program Committee, will use the following priorities in reallocation of ARRA funds. In all cases, the primary factor will be readiness to obligate funds before March 1, 2010. ARRA funds will be reallocated as follows:

- 1. To another local agency project within the same agency.
- 2. To another local agency project within the same ODOT region (or the same MPO if applicable).
- 3. To an existing ARRA or STIP project statewide that needs additional funds.
- 4. To an ODOT project.

Please send a copy of your contingency plan and/or additional projects to your Local Agency Liaison no later than September 15, 2009.

Sincerely,

Martin E. Andersen For Local Government Section

Local Agency Liaison

Materials following this page were distributed at the meeting.

# The Portland Metro Climate Prosperity Project

#### Mission

The challenges of climate change also present opportunities – those that are waiting to be tapped at the intersection of economic development and climate protection.

To capitalize on them, the Portland Metro Climate Prosperity Project has committed to creating a robust green economy that produces new jobs and talent, products and technologies, and energy and cost savings.

The shoots of this green economy already show. The Portland region has a long-standing history of progressive land use and transportation planning. We developed the nation's first climate plan in 1993 and have reduced our emissions significantly. But we are setting our sights higher.

Climate Prosperity will knit the region's numerous economic development and climate-related initiatives together, providing a framework to drive rapid transformation.

Businesses, local governments, nonprofits and academic institutions are essential actors. They will work in tandem to create green savings, green opportunities and green talent.

#### **Regional Approach**

The Portland region is heading in the right direction, but without clear intention or cohesive structure and at too slow a pace. Climate Prosperity provides a mechanism to connect organizations around a plan of action with clear, common and urgent goals.

A working group of business, government, nonprofit, and academic representatives has begun the work, taking stock of the organizations and initiatives working on facets of a regional green economy.

These groups have an open invitation to join us at the table as we develop a Greenprint to guide our actions. The Climate Prosperity team will continue to connect and engage with organizations throughout the region to grow the momentum and strength of the effort.

While we will start by tapping a small number of organizations that are committed to change, over the coming years we will aim for nothing less than region-wide adoption of the Climate Prosperity framework.

#### **Green Savings**

Portland Metro isn't starting at square one. The region has seen significant **green savings**, as Portlanders are driving less and emitting less carbon. Emissions dropped to 1990 levels during the same period the economy grew 30%.

In *Portland's Green Dividend*, Oregon economist Joe Cortright reports that within the city the average Portlander drives four fewer miles per day than the national average, saving \$1.1 billion at the pump yearly.

These results are significant, but we can't and won't stop here. Our goal is to continue to dramatically reduce emissions and to reinvest the savings in the region.

Already we're reinvesting \$1.1 billion. Imagine the results we will deliver through a comprehensive fossil fuel reduction strategy.

#### **Green Opportunity**

Portland Metro's **green opportunity** includes the development of new and exportable technologies, products and services that reduce greenhouse gas emissions.

Portland boasts both a robust green building cluster and a significant renewable energy sector. But the growth of these sectors hasn't yet been matched by adequate venture capital. Climate Prosperity will focus on increasing VC investments in our clean tech and sustainable industries.

Regional coordination around climate planning will help grow our green markets, thus luring new companies and capital as well as increasing opportunity for existing businesses.

#### **Green Talent**

To supply the workforce for our emerging low-carbon industries, we need to teach the right skill sets. Climate Prosperity will focus on the development of **green talent** and training as well as job growth.

Workforce development programs at regional universities and community colleges have set us on the right track. We need to step up and coordinate the effort to provide jobs and help ensure our brain trust stays local.

We will nurture a healthy feedback loop between industries employing green workers and institutions teaching essential skills. We aim to grow both and develop a regional advantage of an educated and specialized workforce.

#### **Contact**

Liz Hopkins Ihopkins@pdxinstitute.org

#### Making the Greatest Place (MGP) Chief Operating Officer (COO) Recommendation

- Click here to view, download and/or print the complete MGP COO Recommendation report.
- For questions and/or to request a copy of the report CD contact <a href="mailto:greatestplace@oregonmetro.gov">greatestplace@oregonmetro.gov</a> or at 503-797-1562.



Date: October 6, 2009

To: JPACT and Interested Parties

From: Deborah Redman, Principal Transportation Planner

Subject: Approval of Guidance for Demonstration of Local Support for Corridor

Refinement Plan

#### **PURPOSE**

Staff seeks JPACT input and approval on the following guidance for local jurisdictions to use in the corridor refinement plan (CRP) prioritization process.

#### **BACKGROUND**

The public review draft 2035 Regional Transportation Plan (RTP) identifies five mobility corridors where more analysis is needed through a future CRP. Refinement plans generally involve a combination of transportation and land use analysis, multiple local jurisdictions and facilities operated by multiple transportation providers. Metro or ODOT will initiate and lead necessary refinement planning in coordination with other affected local, regional and state agencies.

The purpose of this memorandum is to get JPACT input and approval on the following guidance to local jurisdictions on how to draft a letter demonstrating local support as a factor to be used in prioritizing the current group of pending CRPs.

## Guidelines for Demonstration of Local Support for Corridor Refinement Plan (CRP)

As one of the five factors that will be used to prioritize the remaining CRPs, the issues relating to local commitment and readiness will be provided by interested jurisdictions, via a letter addressed to JPACT and the Metro Council. The letter must be received by November 2, 2009.

The four specific measures of local commitment, identified below, will be scored low, medium or high:

- Local support: Letter(s) from local jurisdiction(s) or coordinating committee (e.g., the
  Multnomah County Coordinating Committee) indicating agreement on going forward. Describe
  how the corridor issues and potential solutions (if any have been identified) are seen. Identify
  areas of agreement and areas of conflict with respect to corridor land use and transportation
  aspirations.
- Community Interest: Identification of levels and sources of community support and/or opposition either to the plan itself or to potential solutions and projects under consideration within the community.

- 3. **Need and Readiness for CRP:** A narrative describing how a CRP in your area is needed to determine transportation solutions to support implementation of land use plans or local aspirations within the Urban Growth Boundary.
  - a. Describe issues related to readiness and urgency.
    - i. Are there specific issues that require land use or investment "certainty" to permit public and private investment or planning to go forward?
    - ii. Is there a need to prevent decisions that may cause problems down the line—e.g., loss of right-of-way or construction of incompatible uses?
    - iii. When does refinement planning for this corridor need to be completed, and why?
- 4. **Local Resource Commitment:** What resources can the local jurisdictions commit to, in terms of in-kind and monetary resources, to leverage the regional commitment?









August 7, 2009

The Honorable David Bragdon, President
The Honorable Carlotta Collette, District 2 Councilor;
Chair, Joint Policy Advisory Committee on Transportation (JPACT)
The Honorable Carl Hosticka, District 3 Councilor
Metro Council
600 NE Grand Ave.
Portland, OR 97232

RE: Mayors of South Metro Cities Support for "I-5 South Corridor Refinement Plan – Wilsonville to North Tigard," RTP Project #11062

Dear Council President Bragdon and Councilors Collette and Hosticka:

All four mayors of the South Portland metropolitan cities of Lake Oswego, Tigard, Tualatin and Wilsonville are writing to request your active support of the "I-5 South Corridor Refinement Plan – Wilsonville to North Tigard," Regional Transportation Plan (RTP) project #11062. Specifically, we seek the region's assistance to elevate the priority of this project as the 'next corridor' study for the 2035 RTP.

Based on Metro's recent work-product entitled, *Mobility Investment Track - Summary of Needs and 2007 Federal Priorities*, dated May 2009, the I-5 South Corridor Refinement Plan is listed more often than any other refinement plan as a 2035 RTP Investment Priority in five key mobility corridors, including:

- Corridor #2 Portland Central City to Tualatin
- Corridor #3 Tualatin to Wilsonville
- Corridor #7 Tualatin to Oregon City
- Corridor #19 Beaverton to Tigard
- Corridor #20 Tigard/Tualatin to Sherwood

The Oregon Department of Transportation reports that the portion of the South Metro I-5 Corridor between Highway 217 and I-205 is the busiest stretch of highway in Oregon—over 156,000 vehicles per day. ODOT also reports that the I-5 Boone Bridge over the Willamette River carries nearly as much traffic as the Columbia River Crossing CRC "project of national significance" and handles one-third more freight than the CRC:

I-5 Major Bridges Daily Traffic Volume							
I-5 Bridge	TOTAL VOLUME	Truck %	Truck Vol				
Interstate CRC	126,600	18%	22,788				
Boone Bridge	122,300	28%	34,244				
Vol Difference	-4,300		11,456				
% Difference	-3.5%		33.5%				

Furthermore, ODOT has indicated in the Metro Urban/Rural Reserves process that the South Metro I-5 Corridor and Boone Bridge is reaching maximum traffic-handling capacity, and will require a "huge" investment of over \$500 million to remedy.

The core reason for this extensive impact on regional corridors is that congestion and chokepoints on the South Metro I-5 Corridor directly impact the operations of Hwy 217 and I-205 — the most crucial highways of the Portland region. And in turn, cities along these routes like Beaverton, Gladstone, Happy









Letter to Metro Council: Mayors of South Metro Cities Support for "I-5 South Corridor Refinement Plan – Wilsonville to North Tigard," RTP Project #11062

Page 2 August 7, 2009

Valley, Milwaukie, Oregon City, Portland and West Linn are directly affected. Other entities such as the Port of Portland and traded-sector industries are also impacted by the operation of the South Metro I-5 Corridor when freight shipments are slowed or unpredictably delayed. Thus, while we mayors of the South Portland region are writing in support of this the I-5 South Corridor Refinement Plan project, the project benefits multiple jurisdictions and economic interests around the region.

A completed I-5 South Corridor Refinement Plan will help determine logical cost-benefit investment decisions on I-5 connectivity enhancements, improved access controls and effective methods of alleviating freight mobility chokepoints in several jurisdictions adjacent to I-5. Reducing the impact of system congestion, capacity constraints and traffic hotspots has been advocated by the Regional Freight and Goods Movement Task Force as key issues for the regional freight transportation system.

Additionally, the Regional Freight and Goods Movement Task Force is advocating that freight-oriented preservation, management and investment priorities should focus on "the core throughway system bottlenecks to improve truck mobility in and through the region," specifically citing that "hotspots of note include...the I-5 South corridor." The I-5 South Corridor Refinement Plan directly addresses these issues and explores potential solutions that help the region to avoid costly investments that may not be beneficial and to selectively target public investments for maximum benefit.

In conjunction with the I-5 South Corridor Refinement Plan project, we also support JPACT's nomination of the High Capacity Transit Corridor number 11, "Portland to Sherwood in the vicinity of Barbur/Hwy 99W Corridor (LRT)" as the region's highest-ranked "Near Term Regional Priority" for study. Examining improved transit options in this larger mobility corridor complements the road study of the I-5 South Plan.

As the region considers future investments in transportation improvements and new urban-growth boundary expansion areas, such as the Coffee Creek industrial area or the Tualatin-Sherwood-Wilsonville area, the region will be better served when we have quantified the limitations of and identified potential modifications within the South Metro I-5 Corridor, which carries more traffic and freight than any other highway segment in Oregon.

We thank you for your time and consideration and look forward to working with the region to advance the I-5 South Corridor Refinement Plan as a critical tool to improve system mobility and reliability that benefits all metro-area jurisdictions and West Coast commerce.

Sincerely,

Jack Hoffman Mayor, City of Lake

Oswego

Craig Dirksen

Mayor, City of Tigard

Lou Ogden

Mayor, City of Tualatin

Tim Knapp

Mayor, City of Wilsonville

cc: Honorable Lynn Peterson, Chair, Clackamas County Board of Commissioners Honorable Ted Wheeler, Chair, Multnomah County Board of Commissioners Honorable Tom Brian, Chair, Washington County Board of Commissioners Jason Tell, Director, Region 1, Oregon Department of Transportation Bill Wyatt, Executive Director, Port of Portland

Cry L. Dilm



August 24, 2009

Council President David Bragdon Councilor Carlotta Colette, JPACT Chair Councilor Carl Hosticka Metro Council Office 600 NE Grand Avenue Portland, Oregon 97232

Dear President Bragdon and Councilors Colette and Hosticka:

For the past few months, the businesses in the south metro area have become much more active and attentive to the transportation needs and concerns in our communities. Our mutual interest in identifying and implementing solutions for the growing traffic congestion and infrastructure planning needs led us to form the South Metro Business Alliance and we are writing you all in that capacity.

I have personally met with Councilor Colette and Councilor Hosticka to share the concerns my colleagues and I have expressed and are now contacting you in hopes of making some progress toward addressing some of those concerns. I understand you have or will be receiving a letter from five mayors of cities in the south metro area supporting a study of the I-5 Corridor in this portion of the region, as directed in Metro Regional Transportation Project Item # 11062.

We are quite pleased our elected leaders support launching the study and want to add our voice of support in favor of moving forward with the project. There is a caveat we would like to offer as well from the perspective of the businesses that rely on transportation infrastructure to maintain the economic underpinnings of the community. That caveat is quite simple and straightforward so allow me to elaborate.

While many transportation studies of this area have already been conducted, we will support completing another one, as long as it is done within the framework of the recommendations drafted into Alternative 7, the plan created by the Policy Steering Committee of the Hwy 99 I-5 Task Force. The members of SMBA believe Alternative 7 should serve as a platform for any additional conversations about transportation in this area. Further, it should be the starting point for moving forward. The new study should not be conducted in a vacuum as though no work or thought has been given to the needs and concerns of this community to date and hence our recommendation.



President David Bragdon Councilor Colette Councilor Hosticka

Page 2

In addition, the study of the needs along the I-5 corridor from Highway 217 to the Boone Bridge should not preclude the commencement of transportation projects that are ready to begin and which address mutually agreed upon existing needs. In other words, this study should not be undertaken in lieu of beginning to conduct work on vital connectivity projects that are desperately needed in our neighborhoods. Our community has waited for many years to have these critical transportation issues addressed and we cannot support simply conducting another survey to determine if there are serious needs to be addressed. There are serious needs and they need to be addressed immediately.

The economic vitality of our entire region depends upon the safe and efficient flow of traffic along I-5 through our towns. As business owners and operators, we are convinced this portion of the region cannot afford any more missteps or missed opportunities. The transportation planning and growth management of this area must become a priority of every elected leader in this region before the economic downturn we are currently experiencing becomes an economic disaster.

I appreciate your diligent attention to the issues I've raised over the past few months and would be happy to invite you all to meet with us if it would serve any productive outcome. In the meantime, you should feel free to contact me if you have any questions. I look forward to learning of your intended actions on these matters and you can be assured we will continue to work with you and the community to find sound solutions to the traffic and transportation issues in our area.

Sincerely,

Trey Chanter

Rasmussen Mercedes

Cc: Commission Chairman Tom Brian

**Commissioner Roy Rogers** 

Jason Tell, ODOT Region 1 Director

**SMBA Members** 



# Damascus

19920 SE Highway 212 Damascus, OR 97089

September 14, 2009

Joint Policy Advisory Committee on Transportation Attn: Carlotta Collette, Chair Metro 600 NE Grand Avenue Portland, OR 97232-2739

SUBJECT: Support for the Request by East Multnomah County Transportation Committee to identify the I-84 to US 26 Corridor Refinement Plan as a Regional Priority in the 2009 Regional Transportation Plan

The economic development of the East Metro area depends on a clear analysis of transportation needs of the area. Roads must have the capacity to handle current traffic demand and to adapt for the future.

The City of Damascus supports the request by the East Multnomah County Transportation Committee to identify the I-84 to US 26 Corridor Refinement Plan as a regional priority in the 2009 Regional Transportation Plan. We believe the Refinement Plan will provide the information necessary to identify appropriate transportation investments needed to foster economic growth and provide adequate statewide freight mobility.

Sincerely

Jim Wright, Mayor City of Damascus

Cc: East Multnomah County Transportation Committee

SEP 1 5 2009